



Richmond Road Complete Street Byron Linear Park Renewal

Open House

January 31st, 2017








Agenda

- Byron Linear Park Context
- What We Heard –
 November 15, 2016 Public
 Meeting #2
- Byron Linear Park Design
- Richmond Road CompleteStreet Update
- Next Steps









Context











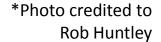
Historical Context



Byron Streetcar

*Photo credited to Andrew King Studios

Byron Farmer's Market









What We Heard

Public Meeting #2 – November 15, 2016

- Pedestrian Connectivity
- Park Themes
- Program Opportunities
- Vehicular Connectivity (Byron and Richmond)





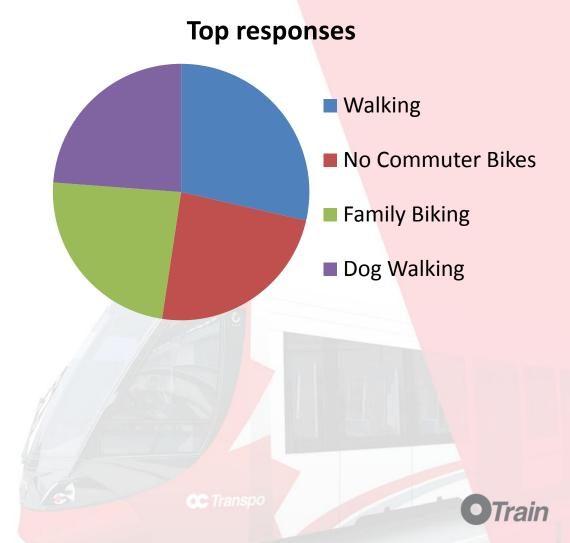






Pedestrian Connectivity

- Types of Uses
- Lighting
- Sidewalks
- Pathway in the Park







Passive Park

























Community Nodes





























Interactive Park











Program Opportunities

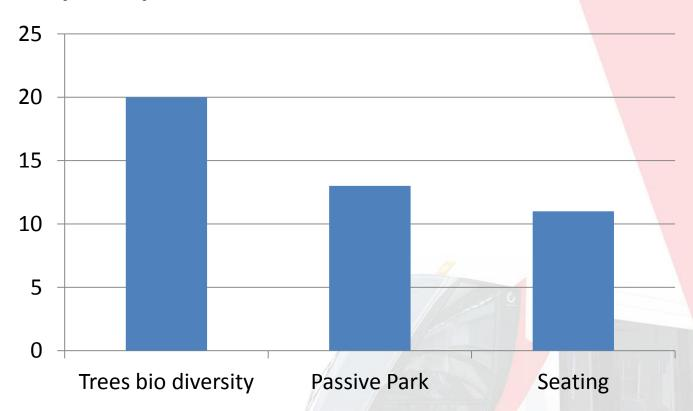
- Public Art
- Play Spaces
- Community Gathering Opportunities
- Sustainability





Program Opportunities

Top 3 responses









Overall Themes

- Natural
- Meets the needs of different demographics in the neighbourhood
- Reflect different uses
- Safety/Roadways









Design Direction

Connectivity

- Between Richmond and Byron Park
- Between east/west ends of Byron
- To original design of the area/Park (area history)
- To larger connections (LRT)

Natural

Safe

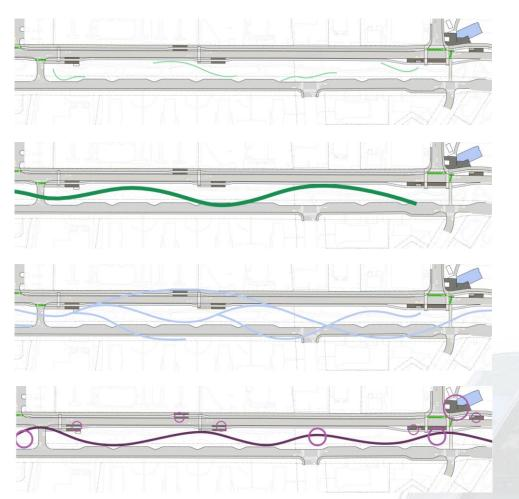








Design Direction



Sustainable Storm Water Systems

Landforms

Native Plantings

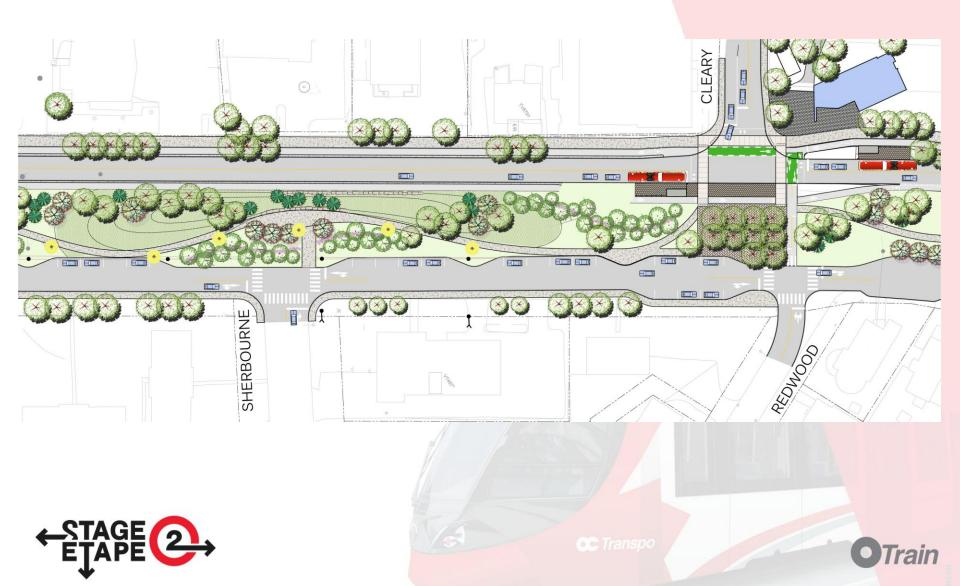
Pathways and People Movement





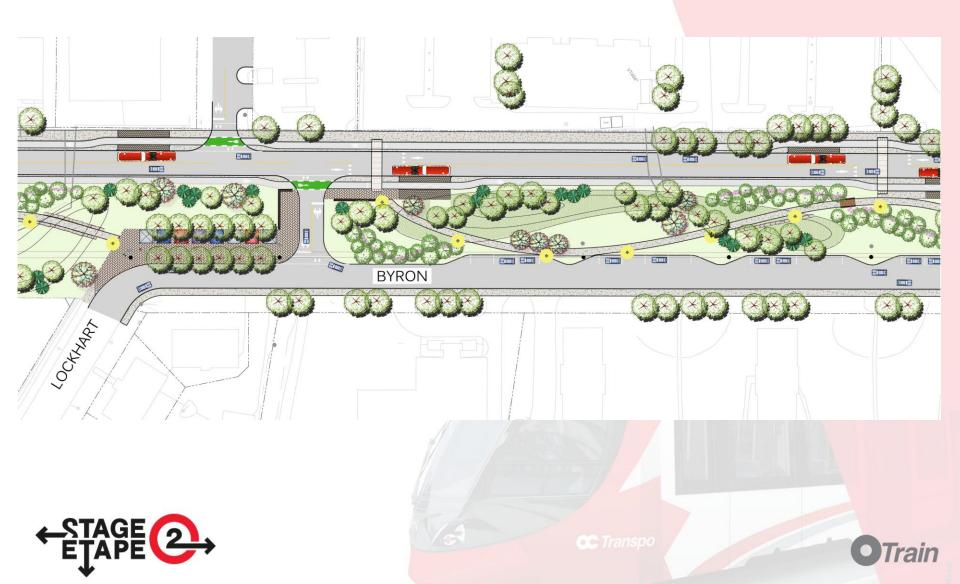


Cleary/Sherbourne



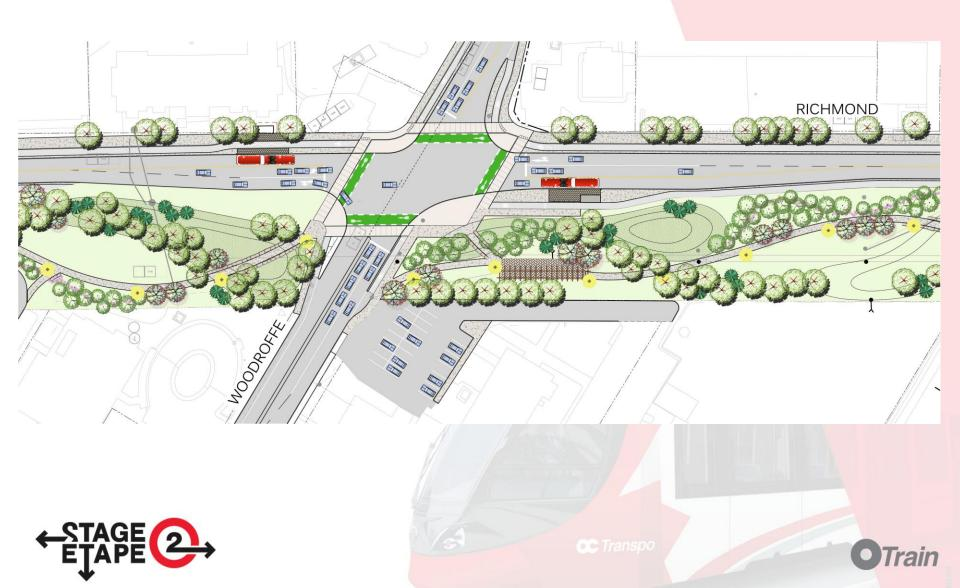


Lockhart





Byron and Woodroffe





Allison





Richardson





Byron Park Elements
































Public Art












Richmond Road Elements











Richmond at Cleary



















Richmond at New Orchard















Complete Street

- Design Refinements:
 - Cycling facilities
 - OC Transpo stop/shelter locations
 - Wavell pedestrian cross-over
 - Furnishing/On-streetParking Nodes







Complete Street
















Complete Street

Nodes:

- Can fit within 16.5 mRight-of-way
- Requires reallocation of roadway elements
- Parking areas to be limited in location, on north side of street only









Next Steps

- Review and incorporate feedback received
- Preliminary functional design
- Public Open House







Thank You!

Marc Magierowicz

Senior Planner (Project Lead)

Marc.magierowicz@ottaw a.ca

613-580-2424 x27820

Ainka Jess

Communications & Stakeholder Relations, Stage 2 Project Office Ainka.jess@ottawa.ca 613-580-2424 x30834

Damon Berlin

Stakeholder Relations,
Confederation Line and
Stage 2 Project Office

<u>Damon.berlin@ottawa.ca</u>

613-580-2424 x12764

Email: richmondbyron@ottawa.ca or stage2@ottawa.ca



