



Airport Parkway and Lester Road Widening Environmental Assessment Study Presentation of the Recommended Plan

Public Open House #3 March 10, 2016





Presentation Outline

- Project Background
 - Project Need
 - Study Findings (June 2015)

Public Feedback

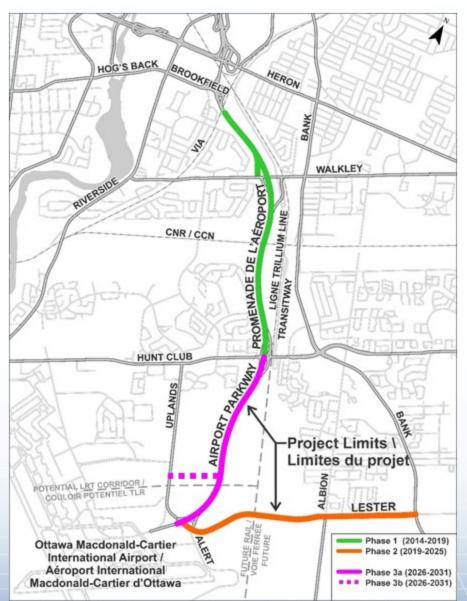
- Design Refinements Recommended Plan
- Next steps





Study Limits

- Airport Parkway from Brookfield Road to the Airport
- Lester Road from Airport Parkway to Bank Street
- New road link from Airport Parkway to Uplands Drive







Study Findings – June 2015

- Widen Airport Parkway from 2 to 4 lanes
- Include a southbound off-ramp at Walkley Road
- Add a multi-use pathway along west side of Airport Parkway
- Provide a roadway connection to Uplands Drive
- Widen Lester Road from 2 to 4 lanes
- Add a multi-use pathway along north side of Lester Road





Public Feedback - Topics

- Need for road widenings
- Need for Walkley off-ramp
- Airport Parkway alignment north of Walkley Road
- Liveability conditions along Walkley Road
- Noise Implications





Project Need

Even with planned investments in rapid transit, the need for the project has been confirmed. It will lead to:

- Reduced Congestion
- Improved Travel Time
- Increased Dependability







Project Need

- Greater Network Dependability
- Improved Safety
- Supported Development







Need for Walkley Off-Ramp

Increased community connectivity and route choice

Reduced neighbourhood cut-through traffic

Improved Emergency Service Vehicle access to the communities

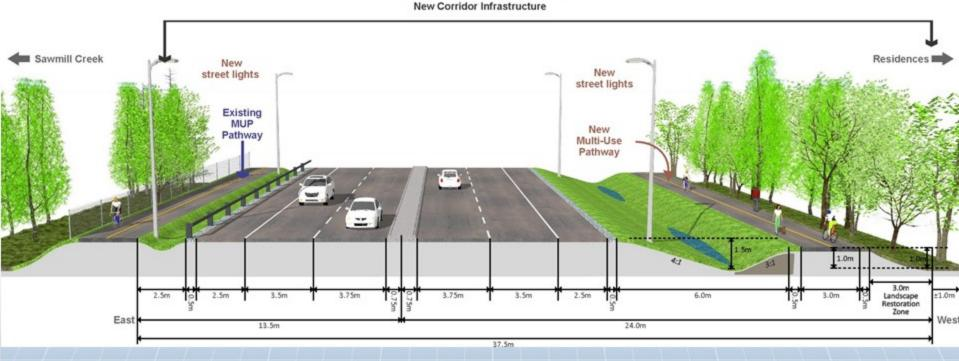




Recommended Plan: Airport Parkway - Brookfield to Walkley

Shift to the east

View Looking South







Recommended Plan: Walkley Off-Ramp/Roundabout








Recommended Plan: Modifications to Walkley Road

Walkley Road: Typical Cross-Section Looking East

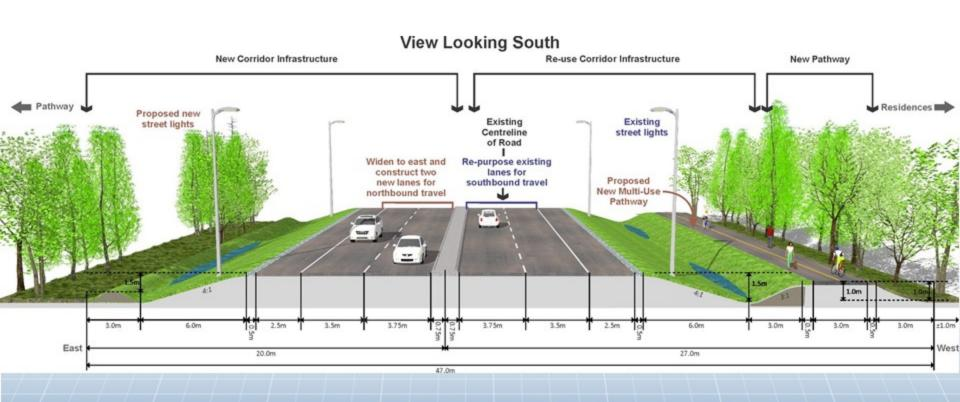






Recommended Plan: Airport Parkway - Walkley to Hunt Club

Widen to the east



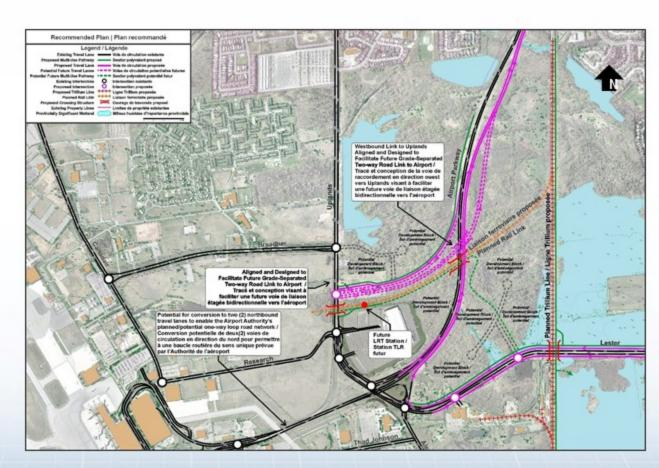




Recommended Plan:

Airport Area

- Use existing interchange
- Provide new link to Uplands Drive
- Integrate with rail connection to the Airport

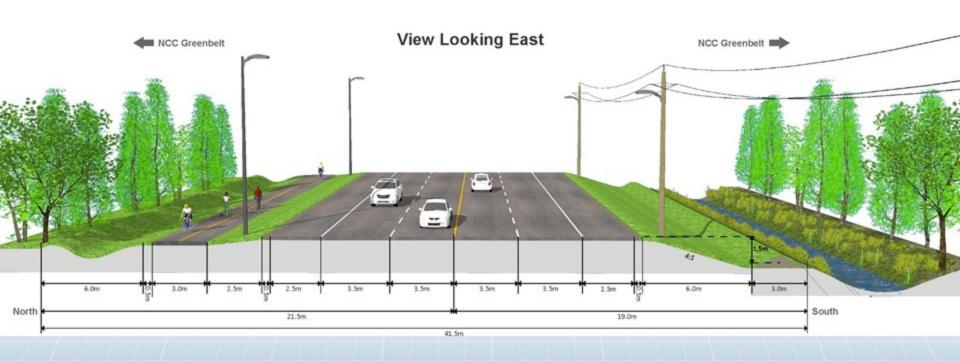






Recommended Plan: Lester Road - Trillium Line to Albion

Avoid Alexander Drain







Recommended Plan: Lester Road - Albion to Meandering Brook

Avoid Sawmill Creek

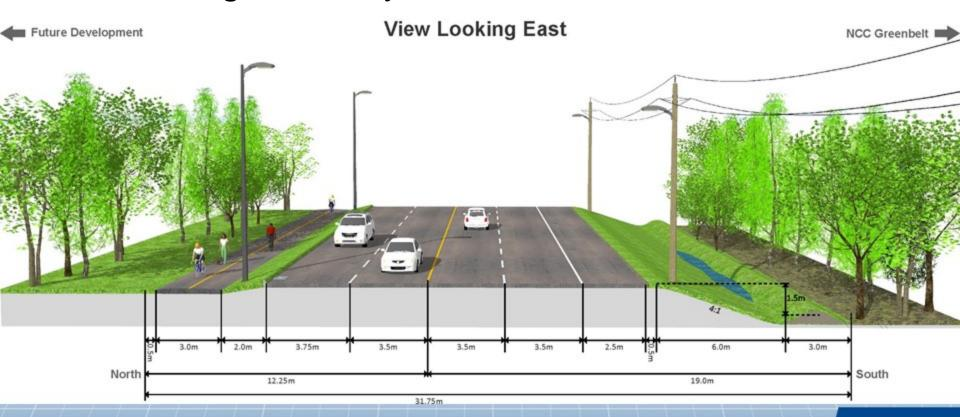






Recommended Plan: Lester Road - Meandering Brook to Bank

Follow Right-of-Way

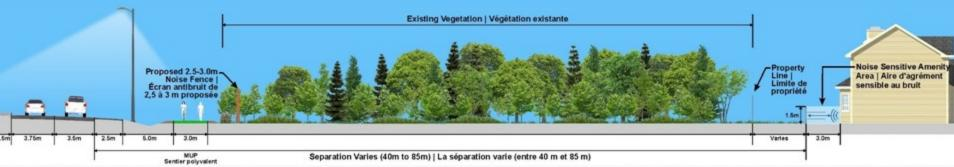




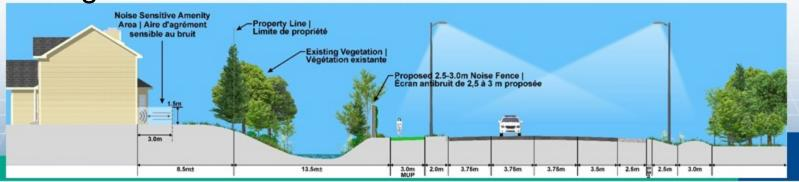


Recommended Plan: Noise Mitigation

- Where warranted, noise mitigation measures are proposed:
 - Along the Airport Parkway Corridor



Along the Lester Road Corridor







Recommended Plan: Managing Impacts on Greenbelt and Natural Heritage

- Apply "no net loss" principle:
 - Compact footprint
 - Wildlife crossings, exclusion fencing
 - Ditch drainage with quality and quantity control
 - Landscaping enhancements
 - Species at Risk Assessment prior to construction







Next Steps

- Project Start-up:
- CGM's #1
- Public Open House #1 (Preferred Solution)
- Consultation Group Meetings #2
- Public Open House #2 (Pre. Preferred Design)
- Consultation Group Meetings #3
- Public Open House #3 (Recommended Plan)
- Transportation Committee and Council
- Environmental Study Report on Public Review

September 2014

December 2014

January 2015

June 2015

June 17, 2015

March 1 & 2, 2016

March 10, 2016

May 2016

June 2016





www.ottawa.ca/airportparkway

Contact: Frank McKinney

(613)580-2424 Ext. 28540

Frank.McKinney@ottawa.ca