Cobden Road Sidewalk Project Iris Street to Elmira Drive

Online Public Consultation August 2022



Background and Purpose

Cobden Road (Iris Street to Elmira Drive)

- Identified as one of the priority pedestrian projects in Ottawa Pedestrian Plan (2013).
- Improve walkability, connectivity, safety and comfort

We welcome your input on any aspect of this project!





Existing Conditions

Transportation Context

- Identified as a Local Road
- 40 km/h speed limit
- 8.0 m wide roadway
- No on-street parking
- No sidewalks

Land-use Context

- Residential on the west side
- Shopping Plaza on the east side
- Major destinations in vicinity parks, schools, future
 O-Train station






Policy and Technical Guidance

The proposed functional design was prepared considering variety of policies, guidelines and standards including (but not limited to):

- Ottawa Pedestrian Plan 2013 Cobden Road is a Phase 2 Ottawa Pedestrian Plan (OPP) project. The OPP can be viewed on the City of Ottawa website at: https://ottawa.ca/en/planning-development-and-construction/official-plan-and-master-plans#ottawa-pedestrian-plan
- **New Official Plan** Transportation policy in this plan states that new local street in outer urban transect shall include sidewalk at least on one side of the street.
- City Standards and Guidelines

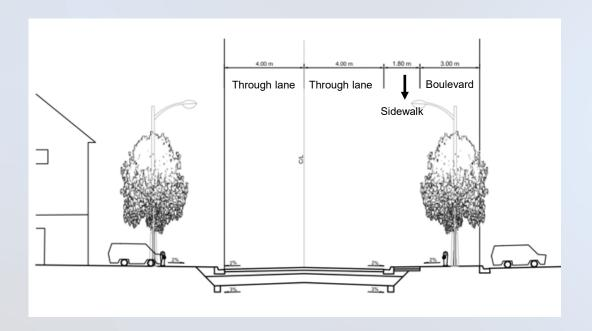




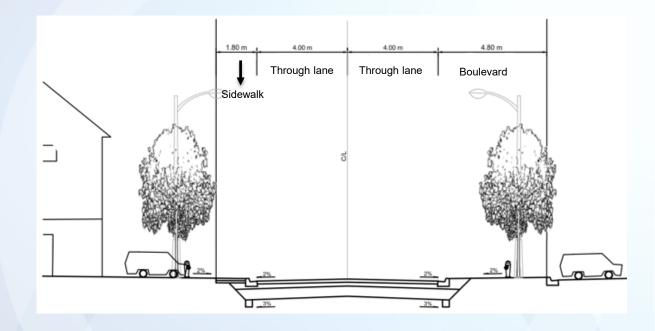


Alternative Sidewalk Location

OPTION 1: New sidewalk **East** of Cobden Road



OPTION 2: New sidewalk **West** of Cobden Road



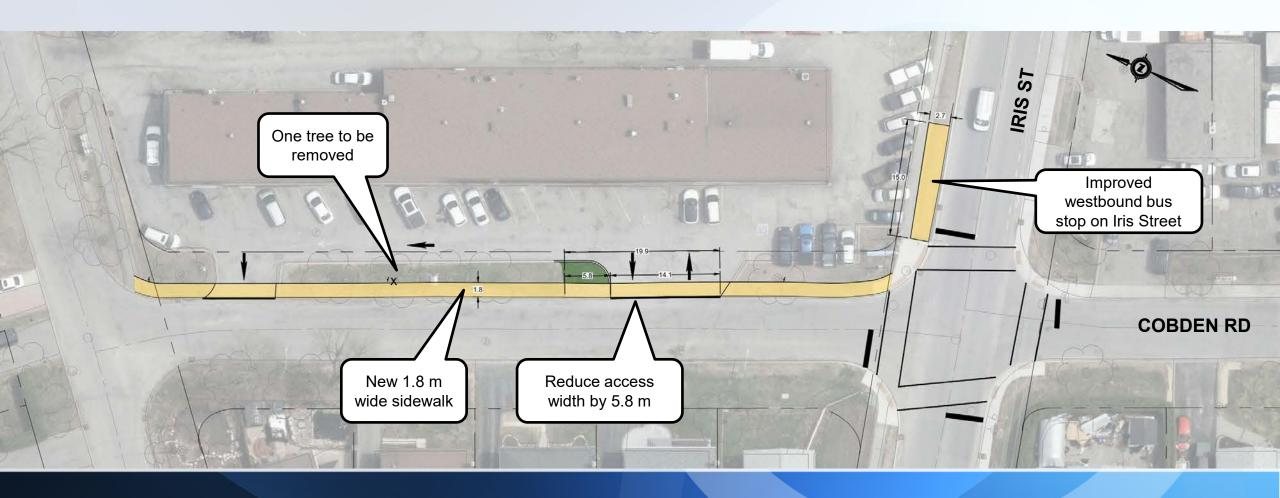


Comparing Alternatives

Criteria	West Side Sidewalk	East Side Sidewalk
Impacted Trees	• Three	• One
Utilities / Street Lights	Relocate two streetlights	No streetlight relocations
Driveway / Access Impacts	Three driveways	 Two shopping plaza accesses (potential to improve existing access)
Connections to Broader Network	 Connects to sidewalks on Iris Street Pedestrian have to cross the street to connect to the sidewalk on Cobden south of Iris and on Elmira east of Cobden 	 Connects to sidewalks on Iris Street Continuous with existing east side sidewalk south of Iris St. Connects to sidewalks on Elmira Dr. east of Cobden Rd;
Pedestrian Demand	Lower pedestrian demand in front of residential homes	Higher pedestrian demand in front of shopping plaza
Vehicle / Pedestrian Conflicts	Lower vehicle demand for residential driveways	Higher vehicle demand for shopping plaza
Serves Transit Passengers	 Connects to bus stop on Iris Street east of Cobden Rd. 	 Connects to bus stops on Iris Street east of Cobden Rd.



DRAFT Recommended Sidewalk Design





Design Features

- 1.8 m wide sidewalk on east side of road
- Reduces the width of southern Shopping Plaza access to Cobden Road by 5.8m
 - Reduces conflict area between pedestrians and vehicles
 - Inbound and outbound vehicle access maintained
- Improve westbound bus stop on Iris Street
- Remove one tree



What's Next?

- Review and consider comments received.
- Adjust the functional design if necessary.
- Detailed Design typically takes one year.
- Construction following the completion of detailed design process.

Please complete the online survey by August 28th,2022.

THANK YOU FOR PARTICIPATING!



