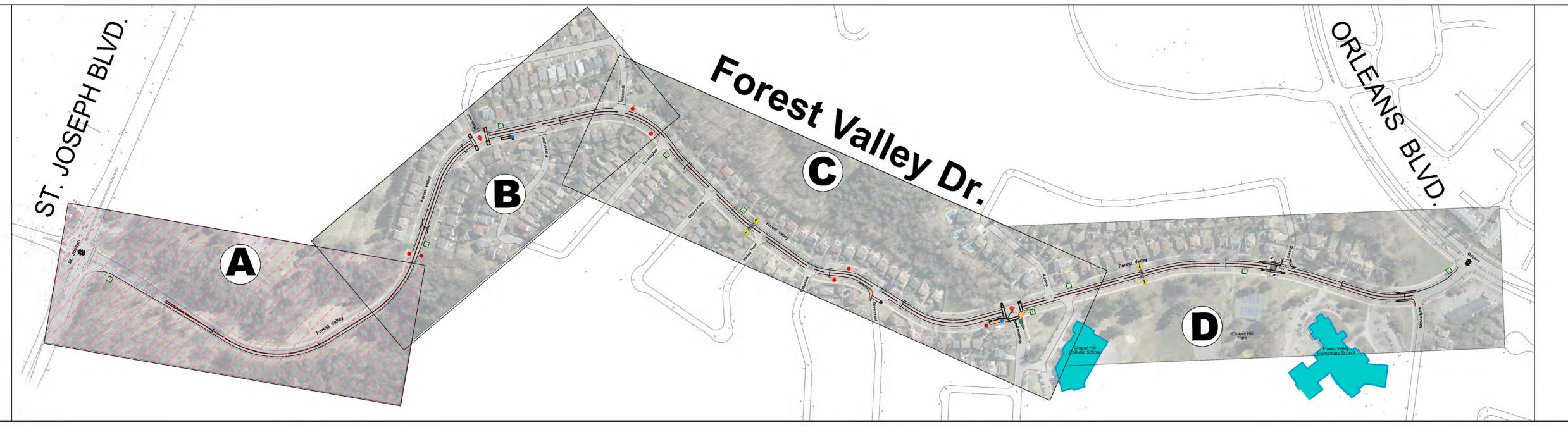





Planning, Real Estate & Economic Dev. Dept. Transportation Planning





SCALE 0 0 10 20

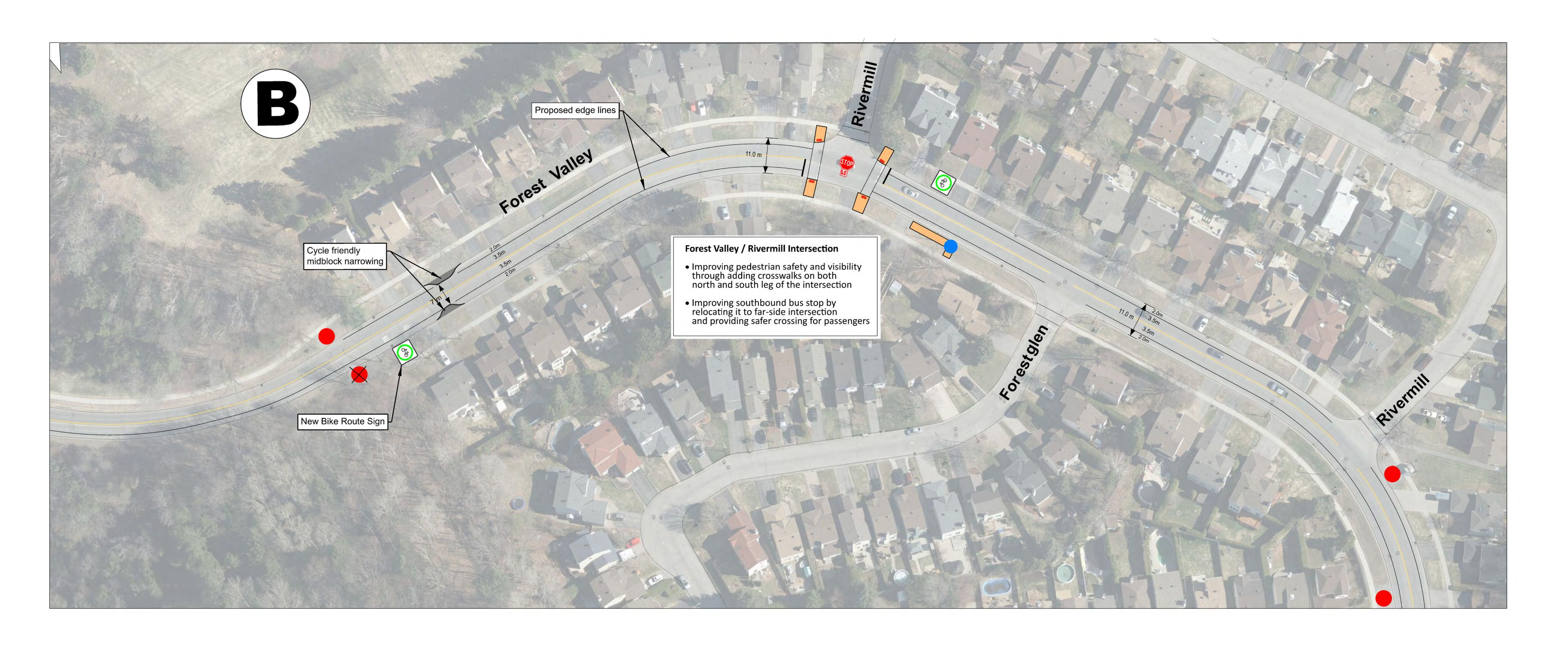
FOREST VALLEY DRIVE

Forest Valley Drive Traffic Calming Study

ST. JOSEPH BLVD. TO ORLEANS BLVD.

Neighbourhood Traffic Calming

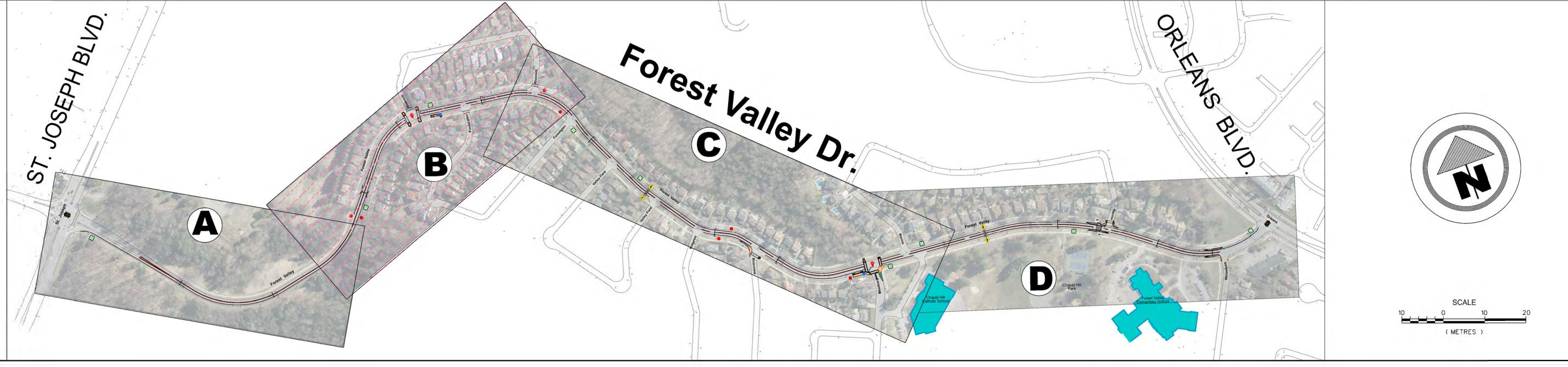
Reviewed By:		Drawing No.:
Kunjan Ghimire		
Completed By:		A
	Ken Taylor	
Scale:	Date:	OPTION 2
1:500	07/21/2022	Sheet 1 of 4







Planning, Real Estate & Economic Dev. Dept. Transportation Planning



FOREST VALLEY DRIVE

Forest Valley Drive Traffic Calming Study

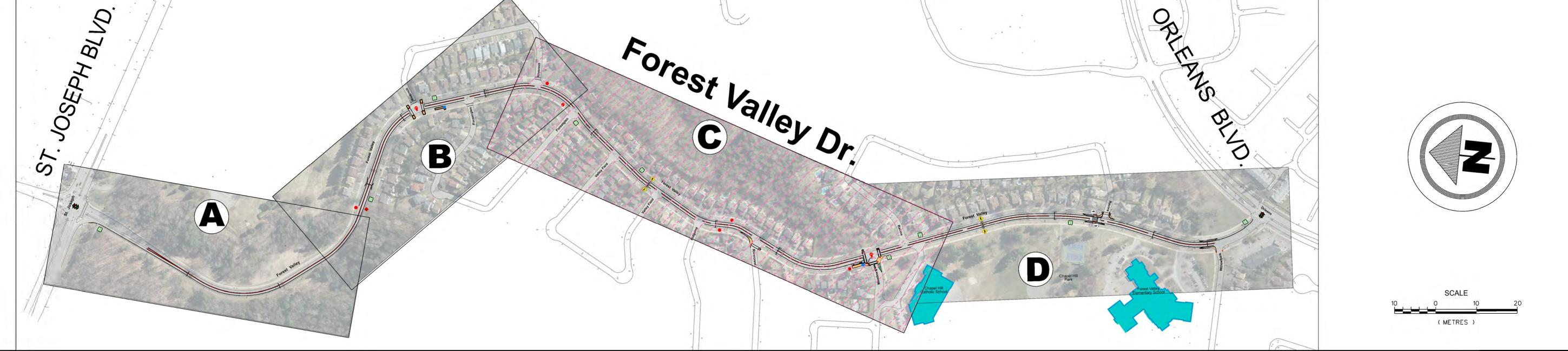
ST. JOSEPH BLVD. TO ORLEANS BLVD.

Neighbourhood Traffic Calming

Reviewed By:		Drawing No.:
Kunjan Ghimire		
completed By:		5
	Ken Taylor	
Scale:	Date:	OPTION 2
1:500	07/21/2022	Sheet 2 of 4







FOREST VALLEY DRIVE

Forest Valley Drive Traffic Calming Study

ST. JOSEPH BLVD. TO ORLEANS BLVD.

Neighbourhood Traffic Calming

Reviewed By:

Kunjan Ghimire

Completed By:

Ken Taylor

Scale:

Drawing No.:

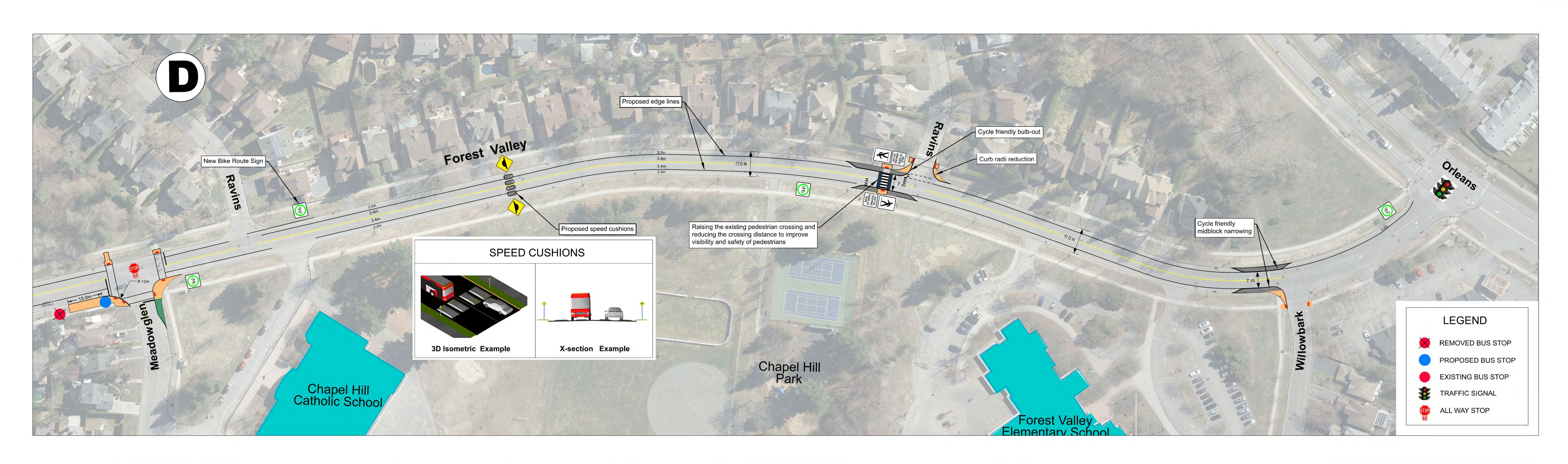
C

OPTION 2

1:500

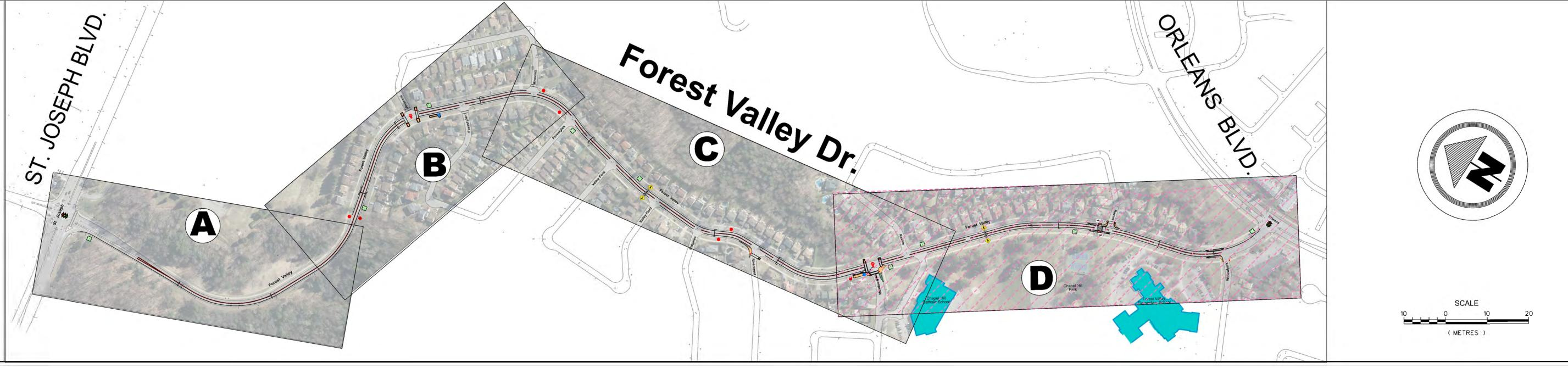
07/21/2022

Sheet 3 of 4





Planning, Real Estate & Economic Dev. Dept. Transportation Planning



FOREST VALLEY DRIVE

Forest Valley Drive Traffic Calming Study

ST. JOSEPH BLVD. TO ORLEANS BLVD.

Neighbourhood Traffic Calming

