WELCOME

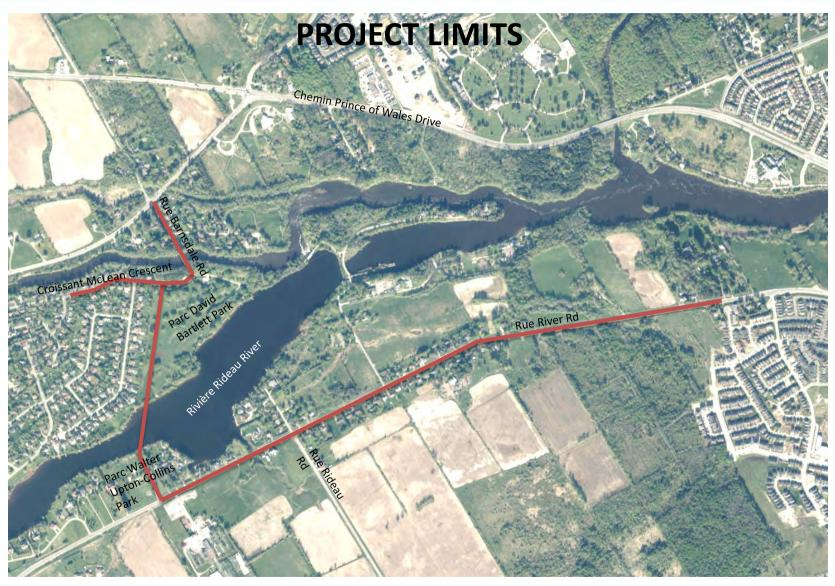
Welcome to the Public Information Session for the Manotick (Phase 1) and North Island Watermain Links Project.

The purpose of this Public Information Session is to present the preliminary design and to inform residents and business owners of the upcoming construction activities.

Please feel free to circulate, review the information presented, discuss issues with the City and the design team and to provide your comments.











PROJECT OVERVIEW

- Construction of a 610 mm transmission watermain in the following areas:
 - River Road: Solarium Avenue to Walter Upton-Collins Park
 - Through Walter Upton-Collins Park to David Bartlett Park, crossing under the Rideau River
 - Through David Bartlett Park to McLean Crescent
 - McLean Crescent: Driscoll Drive to Barnsdale Road
- Construction of a 400 mm watermain on Barnsdale Road: McLean Crescent to Rideau Valley Drive, crossing under the Rideau River
- Reinstatement of the roadway, grassed boulevard and affected landscaped areas once the underground work is complete. No changes to the existing road geometry are proposed.





SCHEDULE

- Review comments from this Public Information Session
- Finalize the drawings in the Winter of 2020.
- Tender the construction contract in the spring of 2020
- Construction is planned to commence in the summer of 2020 and extend over two construction seasons





THANK YOU

Thank you for your attendance. We encourage you to provide feedback on the upcoming construction by email or in writing using one of the comment sheets provided. Please deposit completed comment sheets in the box provided or mail/fax/email your comments to the address shown on the bottom of the comment sheet by **Friday**, **December 20, 2019**.

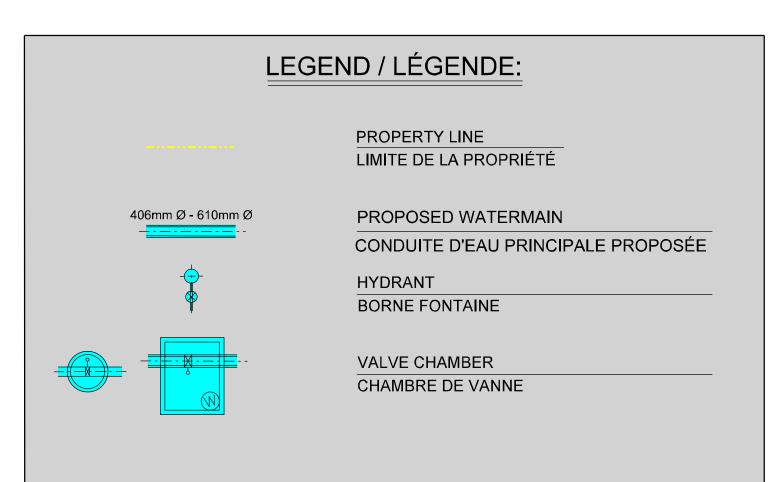
All information/comments received will be maintained on file for reference during the construction period. The information collected will only be used for the purposes for which it was collected and may be shared with the Ward Councillor for a consistent purpose. With the exception of personal information, all comments will become part of the public record.

Accessible formats and communication supports are available, upon request, at the following link: https://app06.ottawa.ca/cgi-bin/form.cgi?dir=accessibility_request&form=form_accessibility_en





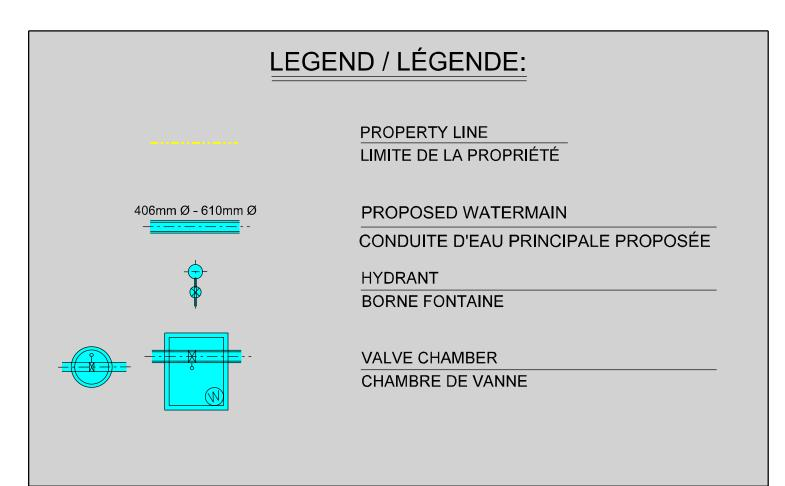












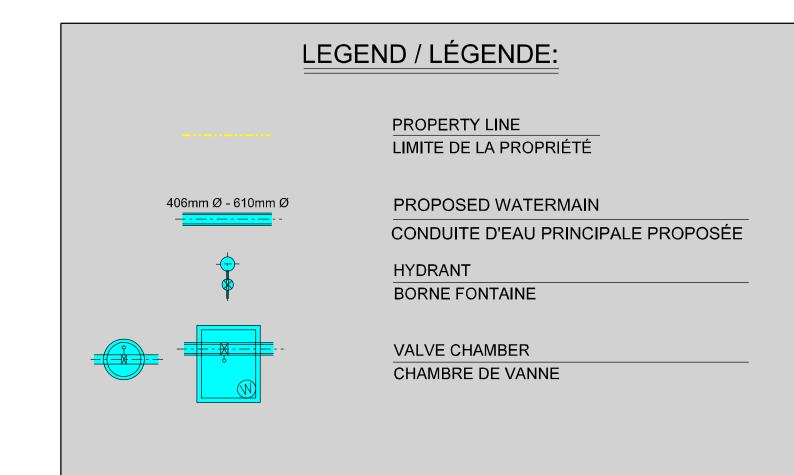






CHEMIN RIDEAU ROAD



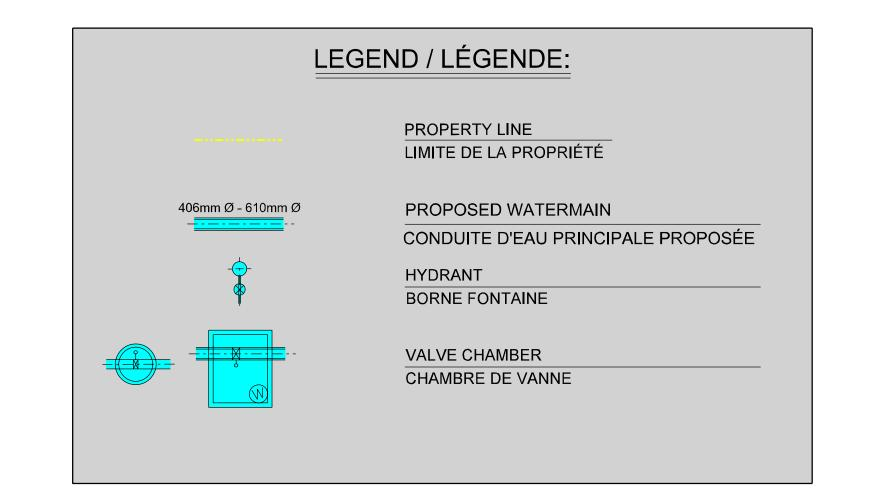








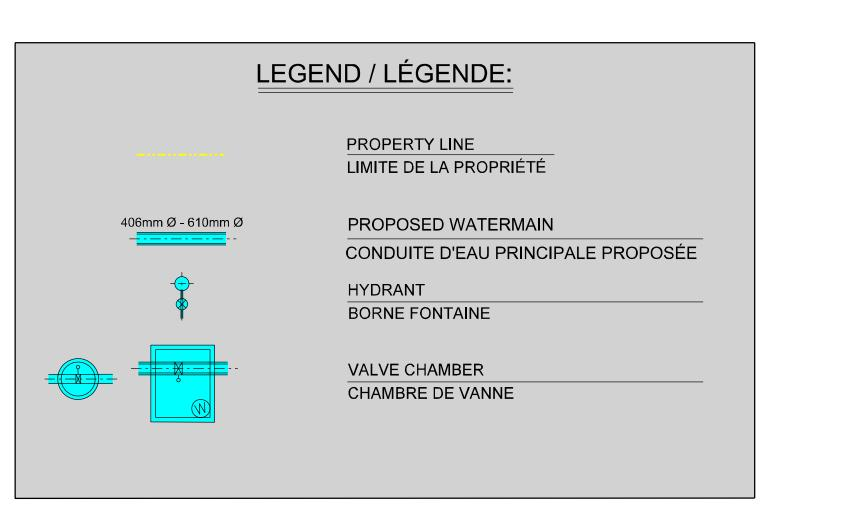
PARC WALTER UPTON - COLLINS PARK








PROMENADE RIDEAU VALLEY DRIVE CROISSANT McLEAN CRESCENT



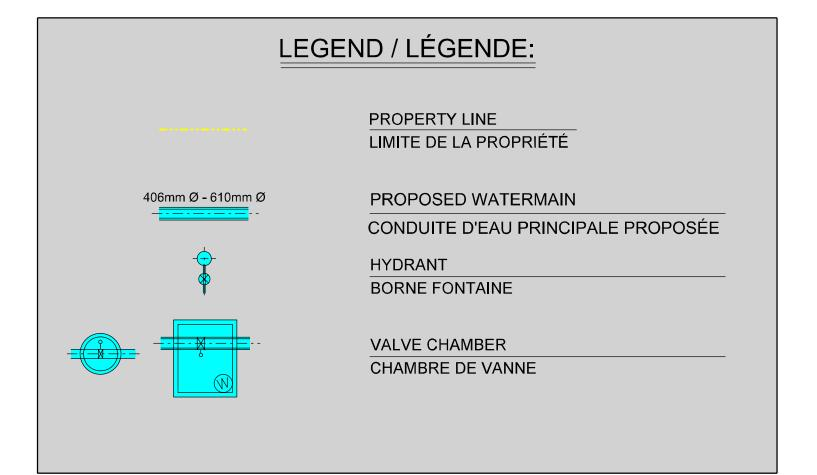









CHEMIN BARNSDALE ROAD RIVIÈRE RIDEAU / RIDEAU RIVER RIVIÈRE RIDEAU / RIDEAU RIVER



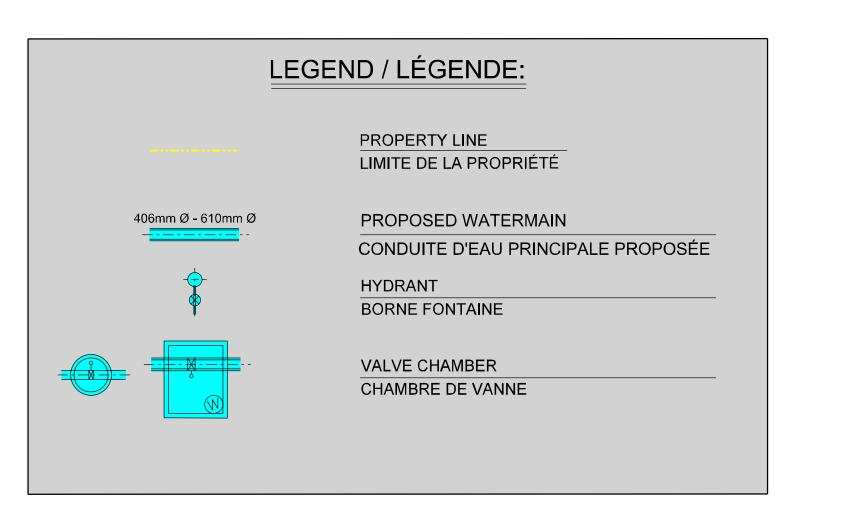




PARC DAVID BARTLETT PARK



CROISSANT McLEAN CRESCENT PROMENADE BRAVAR DRIVE





CROISSANT McLEAN CRESCENT



RIVIÈRE RIDEAU / RIDEAU RIVER



RIVIÈRE RIDEAU / RIDEAU RIVER _____ CHEMIN RIVER ROAD

