

# 2020 HIGHLIGHTS Planning, Infrastructure and Economic Development







# Maintaining Business Continuity During Pandemic

2020 was a busy year for all areas of PIED. In addition to the work completed by PIED service areas, staff adapted to challenges posed by the ongoing COVID-19 pandemic faced by municipalities across the country. A few highlights were:

- Keeping our Service Centres running with safety measures and plexiglass barriers
- Staff were redeployed to support Ottawa Public Health in various capacities
- Rink 3 at Ray Friel Arena was converted to COVID Testing Site.







### **About Building Code Services**

The Building Code Services service area is the regulatory authority for building construction for the City. The service area enforces the Ontario Building Code (OBC) to protect the public. The OBC establishes uniform minimum standards for health, life safety, fire protection, access, energy efficiency and structural sufficiency that must be included in the design and construction of a building.

77,000+
Building Inspections

18,500+
Mechanical Inspections

23,500+
Plumbing Inspections



### **Continuity in Building Code Services**

Building Officials continued providing exceptional service during the COVID-19 pandemic. Plan reviews and inspections continued, ensuring all clients received uninterrupted service.





### **Accommodating Service Counters**

With the closure of City buildings and service counters BCS redesigned its service delivery model ensuring all clients were able to submit applications and obtain issued permits during the COVID-19 pandemic.





# Permanent Signs on Private Property By-law Review

Building Code Services reviewed the Permanent Signs on Private Property By-law in 2020 and provided recommendations to improve the By-law's perceived difficulties regarding signage height, restrictive provisions, illuminated signage and sign technology that continues to evolve.

Recommendations were approved by Council in January 2021. Check the <u>Permanent Signs on Private Property By-law</u> webpage to learn more.







### **About Corporate Real Estate Office**

The Corporate Real Estate Office (CREO) acts as the City's centre of real estate expertise. Their services play an essential role in promoting Ottawa's economic growth by facilitating city real estate initiatives.

**20**License/Temporary
Occupancies

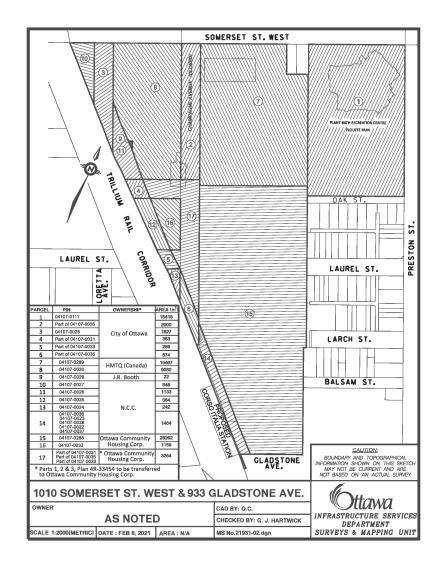
25
Land Access
Permits

**260**Internal Appraisal Assignments



# Somerset-Gladstone Land Acquisition

One key initiative has been negotiating the acquisition of federally owned 1010 Somerset Street to enable a larger 8.52ha (21 acres) land assembly in the Corso Italia District. CREO is bringing forward a report to Council in March 2021. With Council approval, CREO will continue to work with Ottawa Community Housing to create a Master Plan concept for Gladstone Village.





# **Leasing Policy**

A draft Leasing Policy was developed that will ensure revenues to the City are maximized and rents cover facility operating costs, where appropriate.





### St. Laurent Proposal

This 0.2914 ha land located at 1209 St. Laurent Boulevard was sold on November 23, 2020. The proposal is for a transit-oriented development in proximity to the St. Laurent LRT Station, providing approximately 204 units in an 18 storey building.







# About Economic Development and Long Range Planning

Economic Development Long Range Planning Services facilitates economic growth in Ottawa by setting the direction and managing the evolution of the City. The service area delivers programs, services, and initiatives that advance job creation and economic diversification while managing the growth of the City through the Official Plan.



# **Economic Recovery Task Force**

Task Force to help assess and support ways the City can help small business owners get through the COVID-19 crises. Working closely with the Mayor's Task Force, they maintained open lines of communication and assessed and rolled-out several measures to support locally-owned shops and restaurants.















### **Energy Evolution – Phase 2**

Transitioning to low-carbon energy sources will help grow the local economy, improve public health, equity and inclusion, increase climate resiliency and mitigate the effects of climate change.

Read more about our **Action Plan!** 







#### **New Official Plan**

The City of Ottawa's Official Plan provides a vision for the City's future growth and a policy framework to guide the City's physical development. In 2019, we began a multi-year process to develop a new Official Plan. In 2020 we released the draft New Official Plan, along with 21 highlight sheets and Feedback forms.

Read more about our **Action Plan!** 





### **Tree Protection By-law**

The City's new tree protection by-law came into effect on January 1, 2021. The new by-law will ensure that trees are considered earlier during infill development scenarios. This new initiative means tree information residing in the urban area must now be submitted before the Committee of Adjustment.

For more information, visit: <a href="https://ottawa.ca/treebylaw.">ottawa.ca/treebylaw</a>.







#### **About Infrastructure Services**

Infrastructure Services mission is to implement city-building priorities from planning and delivering infrastructure projects, to managing infrastructure assets and investments.

\$50 B
Infrastructure Assets
to Manage

\$1.5 B
Value of Active Projects

**500**+ Active Capital Projects



# **Elgin Street Renewal**

2020 saw the completed construction along Elgin Street!

Check the <u>Welcome to Elgin Street video</u> to see more!





### Jackie Holzman Bridge

The <u>Jackie Holzman Bridge</u> (formerly the Harmer Avenue Pedestrian Bridge), is now open for use!

The bridge will reduce distances, provide a safe cycling and walking path for residents, shorten commute times and offer a dedicated active and sustainable transportation route.





#### **Concrete Sidewalks**

In 2020, we tested and sampled over 600 concrete sidewalks for comprehensive strength!











### **About Planning Services**

Planning Services plays a very important role for the City of Ottawa. By managing the evolution of the city, we are helping to enhance the quality of life so that people can live, prosper and connect in neighbourhoods, buildings and spaces that are vibrant, well designed, safely built and sustainable.

1,137
Applications Received

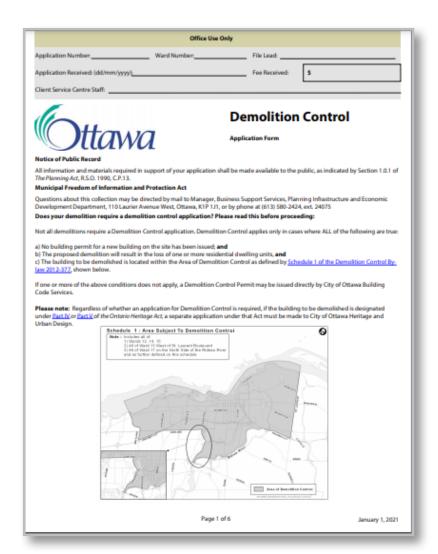
**965**Delegated Authority

**172**Non-Delegated Authority



# Digital Processing of Applications

A new electronic development application submission and file creation process was developed. Read more about the planning applications and building permit approval process on their webpage to see more.





# New Three Tower Development at 400 Albert Street

The three towers will be 23, 29 and 35 storeys combined. There will be approximately 930 residential dwelling units, with ground and second-floor commercial uses. The underground parking garage will be accessible from Bay Street and provide a total of 430 parking spaces.





#### **New Amazon Warehouse**

The new Amazon Warehouse located in Barrhaven will be a 2.7 million square foot building, making it the largest building ever built in Ottawa. The building is expected to create 2000 more jobs.







# **About Right of Way, Heritage** and Urban Design Services

Right of Way, Heritage and Urban Design Services is responsible for building a vibrant and safe public realm to protect and enhance Ottawa's legacy.

11,860
Right of way Permits Issued

**96**Heritage Permits Issued

\$158,79M
Total letter of credit reduction



# Using data to promote well-being and assist with planning our city

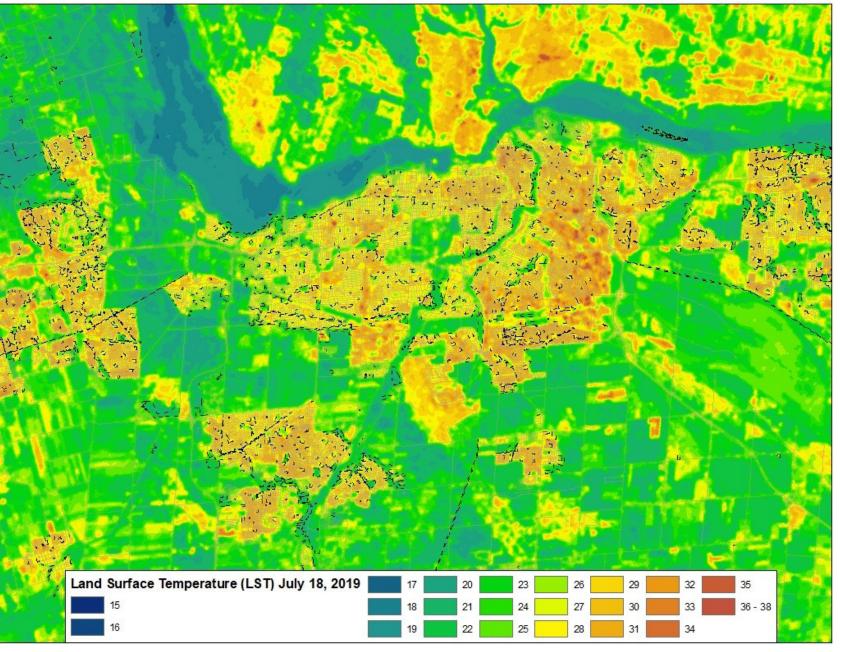
The Geospatial Analytics, Technology and Solutions (GATS) Branch developed innovative solutions to support a wide range of key City projects, including:

**Using Location Intelligence to Inform Extreme Heat Operations (page 34)** 

**Diversity Heat Map (page 35)** 

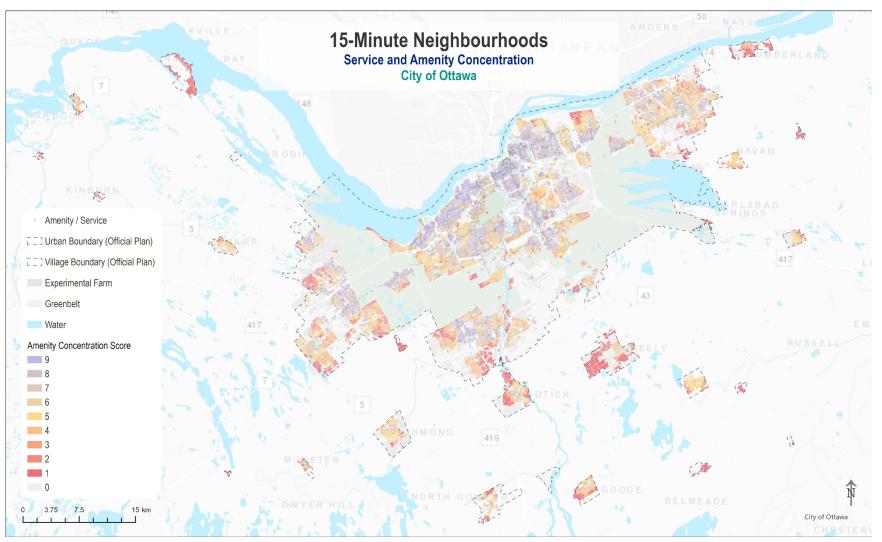
# Using Location Intelligence to Inform Extreme Heat Operations

In 2020, GATS was called upon by the **Emergency Operations Centre (EOC)** and Ottawa Public Health (OPH) to provide locational intelligence in their quest to determine ideal locations for Extreme Heat Refuge Centres. With the power of location intelligence and geographic information science they were able to put the best information available in front of the EOC and OPH to aid them in making important decisions to support vulnerable Ottawa residents.



#### **Diversity Heat Map**


A new Diversity Heat Map was created depicting the distribution and diversity of key neighbourhood elements and services: Transit, Grocery, Convenience Retail, Parks, Schools, Daycare, Health Services and Recreation facilities that are within a 15-minute walk for residents throughout the urban area. The geospatial insights will be used to support new growth management policies within the new Official Plan with our goal of creating "15-minute neighbourhoods."





# Patio Innovation Program COVID-19 Economic Recovery

A successful initiative was the development of the Patio Innovation Program, a series of measures developed to support restaurants and retail patios by reducing / waiving fees, allowing new forms of installations, and accelerating permit approvals. Check the right-of-way patio program webpage to see more.





### **ByWard Market Public Realm Plan**

On January 27, 2021, Council approved the ByWard Market Public Realm Plan, which provides a vision for the network of public spaces in the ByWard Market. The plan provides a roadmap to guide its physical transformation over time and a framework to help coordinate reinvestment among multiple partners to ensure it remains a place befitting to define Ottawa's image. Check out the ByWard Market Public Realm page to see more.







# **About Business and Technical Support Services**

Business and Technical Support Services has an essential role in ensuring service areas are equipped to deliver on their mandates. They oversee departmental and corporate goals by providing business planning, strategic support, performance management and reporting, and effective communication and engagement strategies to internal and external stakeholders.

348
Committee Reports
Reviewed

421
Stakeholder
Engagement Events

**758**Corporate Inquiries



# **Older Adult Program Benches**

PIED has constructed nine new Older Adult Program (OAP) benches to various wards around the City.






# New Official Plan Engagement

In 2020, we continued our multi-year process to engage with the residents of Ottawa on the New Official Plan.

25,114
People reached

28
Engagement
Sessions





# **Planning Primer Engagement**

By helping residents become more aware of and more involved in the land-use planning process. 2020 saw an online version of the Planning Primer Program. Access the planning primer's webpage to receive more information or register for a course.

