

# Varley Drive and Leacock Drive Proposed Sidewalk Projects



# 2013 Ottawa Pedestrian Plan & Policy

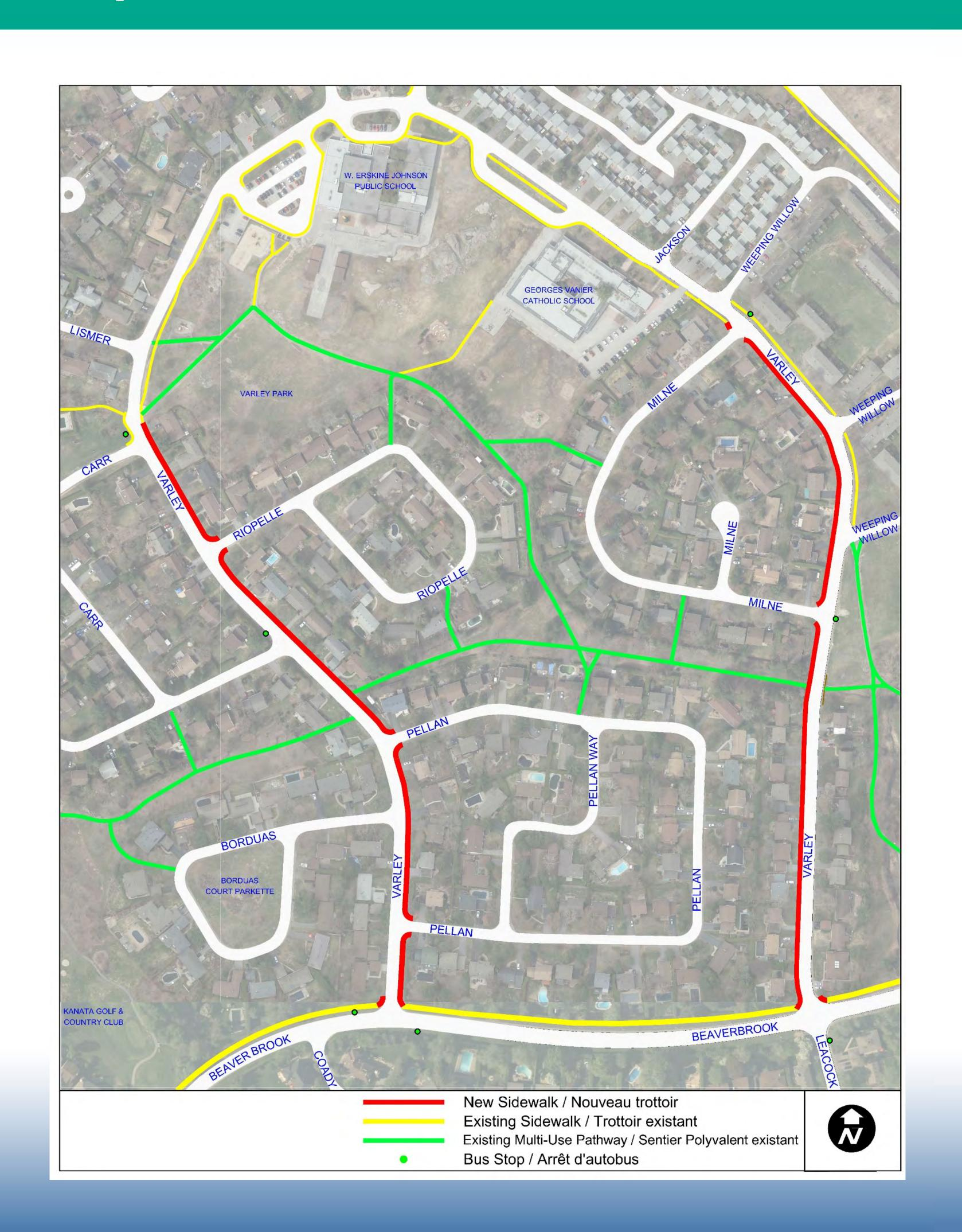
- Varley Drive and Leacock Drive are both projects identified in the Ottawa
  Pedestrian Plan (OPP). The OPP can be viewed on the City of Ottawa website at:
  - https://ottawa.ca/en/planning-development-and-construction/official-plan-and-master-plans#ottawa-pedestrian-plan
- City policy as part of the OPP states that collector roads should have a pedestrian facility on both sides of the roadway. Due to budget limits, the City is proposing to complete the inner loop of Varley, the outer loop of Leacock and the short connections to bus stops within the project limits. This proposal would:
  - provide access to schools including: W. Erskine Johnston Public School, Georges Vanier Catholic School, Stephen Leacock Public School and Earl of March Secondary School
  - provide access to parks: Borduas Court Parkette, Holly Acres Park, Neilson Park, Varley Park and Lytle Park, Craig Park, Gow Park, Alice Wilson Woods, Sandwell Green Park and Casgrain Park
  - serve transit users on route 265
  - connect to the existing sidewalks and pathways both on and connecting to Varley Drive and Leacock Drive



## Varley Drive "Inner Loop" Proposed Sidewalk Project

East side of Varley Drive from the west intersection of Beaverbrook Road to the north leg of Carr Crescent

West side of Varley Drive from the east intersection of Beaverbrook Road to the north leg of Milne Crescent





# Construction Details

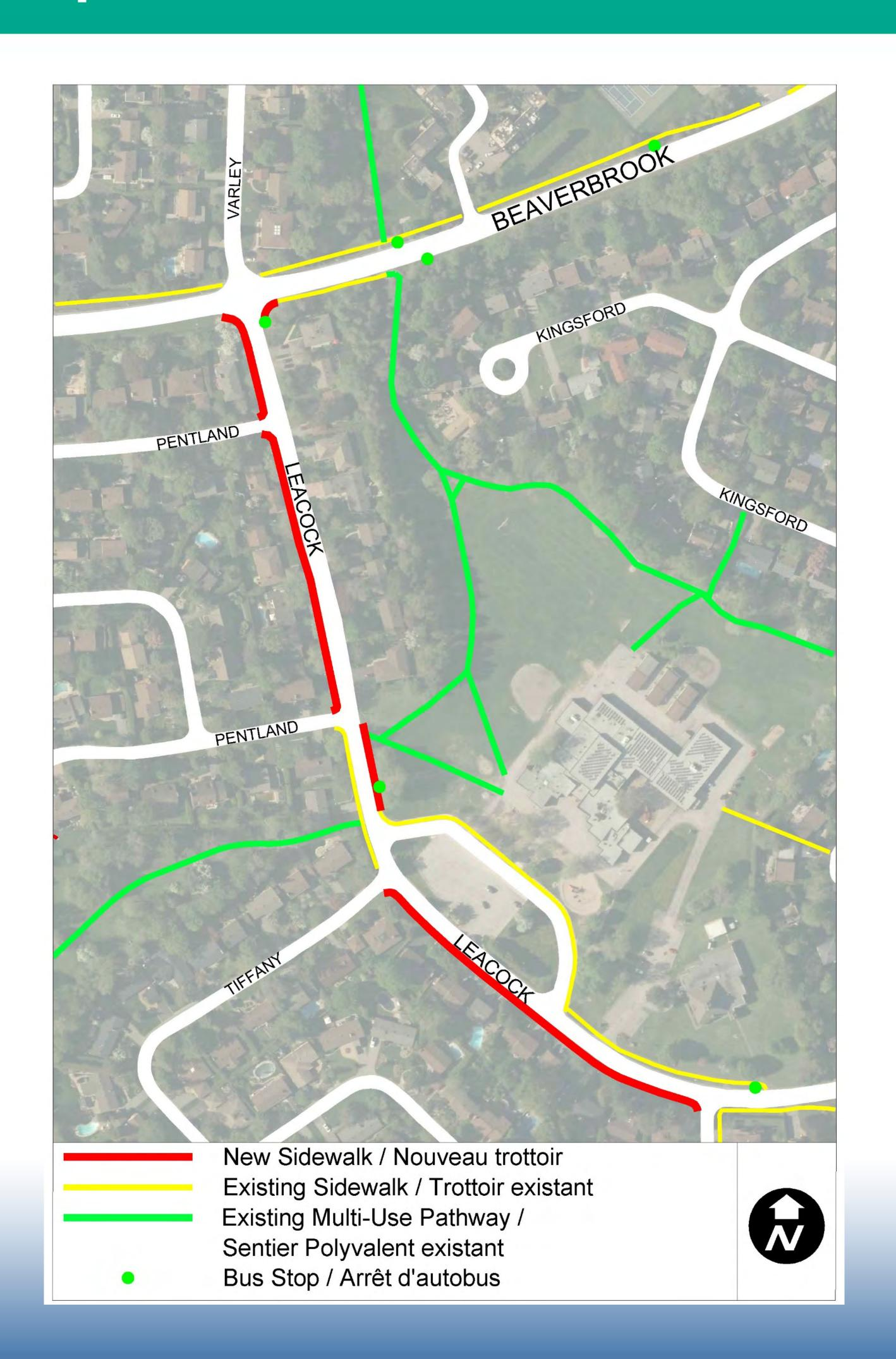
- 2.0m in width
- East side of Varley from Beaverbrook Road West to north leg of Carr Crescent:
  - 490m in length generally behind curb, maintains existing street width except for short section of 7.0m where there are very short driveways.
  - 6 trees would most likely be removed and replaced located at 66 Varley, 74 Varley, 76
    Varley, 88 Varley, 60 Pellan and 2 Pellan
- West side of Varley from Beaverbrook Road East to north leg of Milne Crescent:
  - 550m in length behind existing curb, maintains 8.5m street width
  - 2 trees would be removed and replaced located at 16 Varley and 32 Varley
- Other street trees to be protected during construction. This includes pruning by qualified personnel prior to construction



## Leacock Drive Proposed Sidewalk Project

West side of Leacock Drive from the west intersection of Beaverbrook Road to The Parkway

East side of Leacock Drive (two short sections) at the existing bus stops





# Construction Details

- 2.0m in width
- 430m in length
- constructed generally behind the existing edge of pavement
- constructed in front of the edge of pavement/curb:
  - Between #4 and #8 Leacock Drive to minimize the impact on driveway length at #4 and #6 and to avoid increasing the slope of the driveway at #8 Leacock Drive
  - At #18 Leacock Drive to avoid impact on the retaining wall and tree
- street trees to be protected during construction. This includes pruning by qualified personnel prior to construction



### Varley Drive and Leacock Drive Proposed Sidewalk

### Other Features: Tightening corner radii

 Narrowing at the intersection of the side street by tightening the corner radii and shortening the crossing to reduce pedestrian crossing distances at intersections.





### Varley Drive and Leacock Drive Proposed Sidewalk

### Other Features:

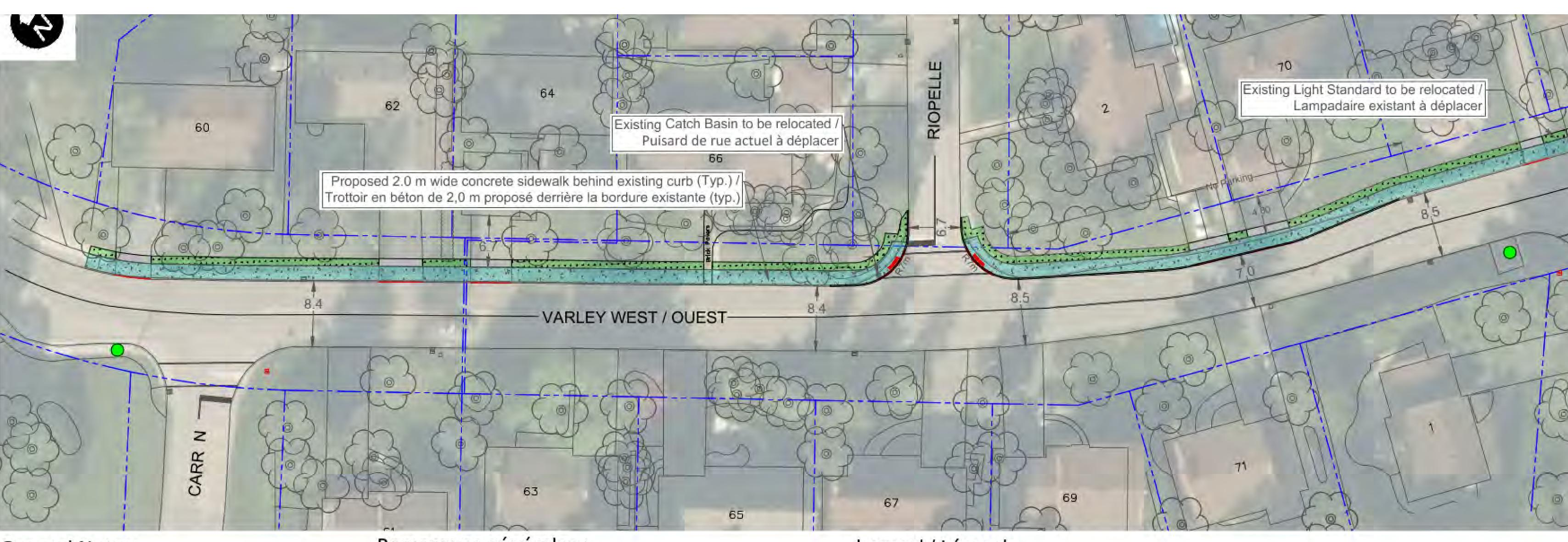
Tactile walking surface indicators (TWSI)





Inner Loop from Beaverbrook Road West to Carr Crescent North

### Carr Crescent north leg to Carr Crescent south leg



#### General Notes:

- All Grading to Provide Positive Drainage to the Road.
- Strips of Residential Driveways to be Removed and Reinstated.
- Width of Removal and Reinstatement of Residential Driveways Will Vary Depending on Slope Required for Drainage.
- Protect Existing Trees Within Work Zone.


#### Remarques générales :

- Tous les travaux de nivellement visent à permettre l'écoulement de l'eau.
- Des bandes d'entrées de cour résidentielles seront retirées et remises en place.
- La largeur des bandes d'entrées de cour résidentielles retirées et remises en place dépendra de la pente requise pour le drainage
- Les arbres se trouvant à l'intérieur du chantier seront protégés.

#### Legend / Légende



New Concrete Paving / Nouveau pavage en béton



Sod / Gazon




Property line / Limite de propriété



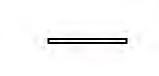
Bus Stop / Arrêt d'autobus



New Asphalt Paving / Nouveau pavage en asphalte



Paver Driveway / Entrée de cour de pavé



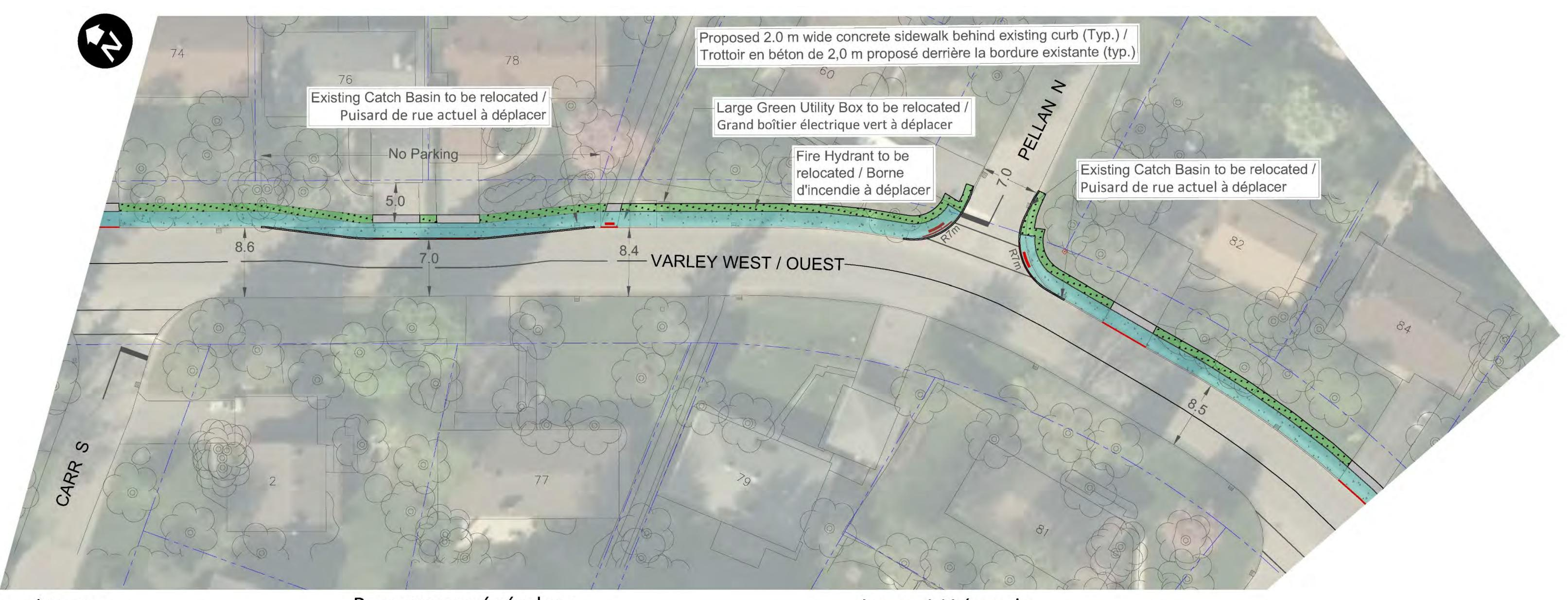
New Concrete Curb / Nouvelle bordure en béton





East side from Beaverbrook Road West to Carr Crescent North

### Carr Crescent south leg to Borduas Court




#### **General Notes:**

- All Grading to Provide Positive Drainage to the Road.
- Strips of Residential Driveways to be Removed and Reinstated.
- Width of Removal and Reinstatement of Residential Driveways Will Vary Depending on Slope Required for Drainage.
- Protect Existing Trees Within Work Zone.

#### Remarques générales :

- Tous les travaux de nivellement visent à permettre l'écoulement de l'eau.
- Des bandes d'entrées de cour résidentielles seront retirées et remises en place.
- La largeur des bandes d'entrées de cour résidentielles retirées et remises en place dépendra de la pente requise pour le drainage
- Les arbres se trouvant à l'intérieur du chantier seront protégés.


#### Legend / Légende



New Concrete Paving / Nouveau pavage en béton



New Asphalt Paving / Nouveau pavage en asphalte



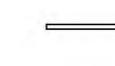
Sod / Gazon




Paver Driveway / Entrée de cour de pavé



Property line / Limite de propriété



New Concrete Curb / Nouvelle bordure en béton



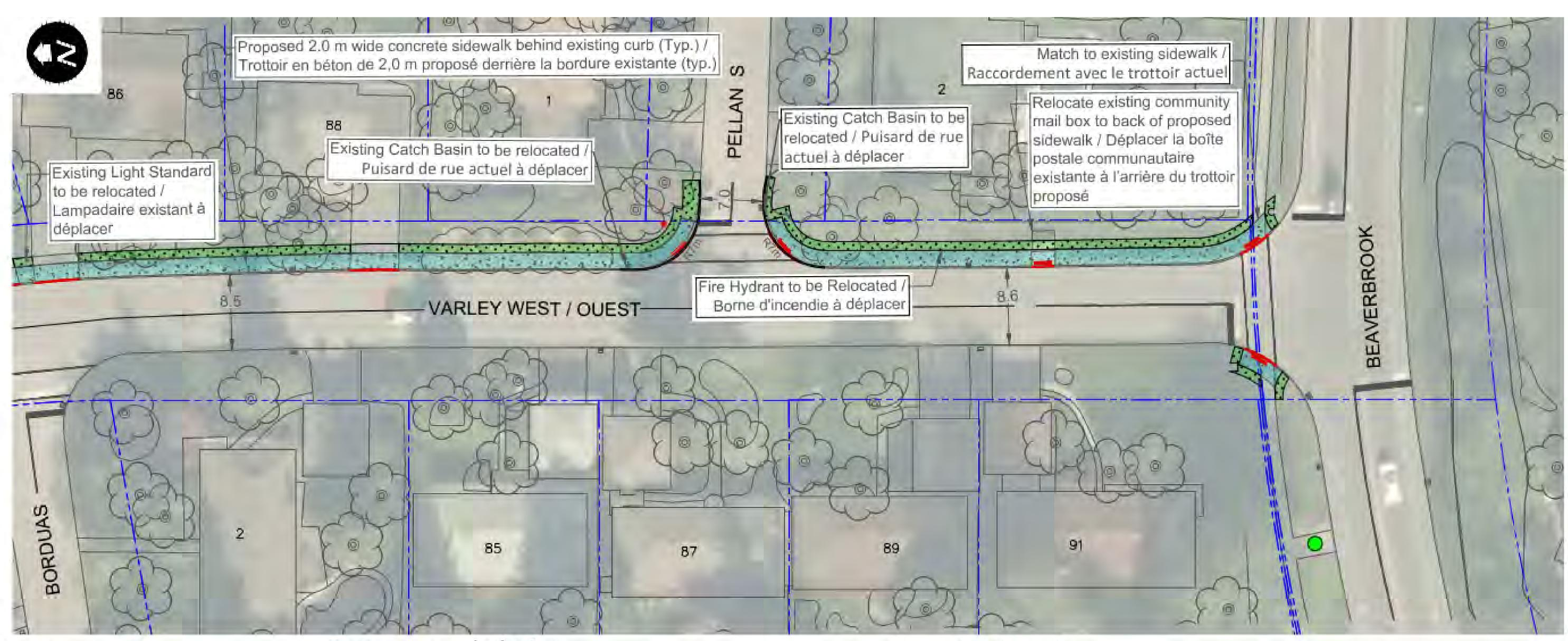
Bus Stop / Arrêt d'autobus





Inner loop from Beaverbrook Road West to Carr Crescent North

### **Borduas Court to Beaverbrook Road West**



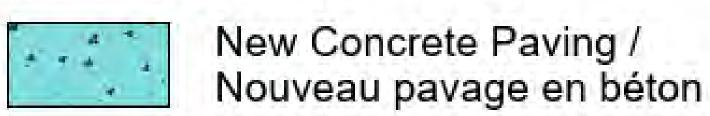
#### General Notes:

- All Grading to Provide Positive Drainage to the Road.
- Strips of Residential Driveways to be Removed and Reinstated.
- Width of Removal and Reinstatement of Residential Driveways Will Vary Depending on Slope Required for Drainage.
- Protect Existing Trees Within Work Zone.

#### Remarques générales :

- Tous les travaux de nivellement visent à permettre l'écoulement de l'eau.
- Des bandes d'entrées de cour résidentielles seront retirées et remises en place.
- La largeur des bandes d'entrées de cour résidentielles retirées et remises en place dépendra de la pente requise pour le drainage
- Les arbres se trouvant à l'intérieur du chantier seront protégés.


#### Legend / Légende













New Asphalt Paving / Nouveau pavage en asphalte



Paver Driveway / Entrée de cour de pavé



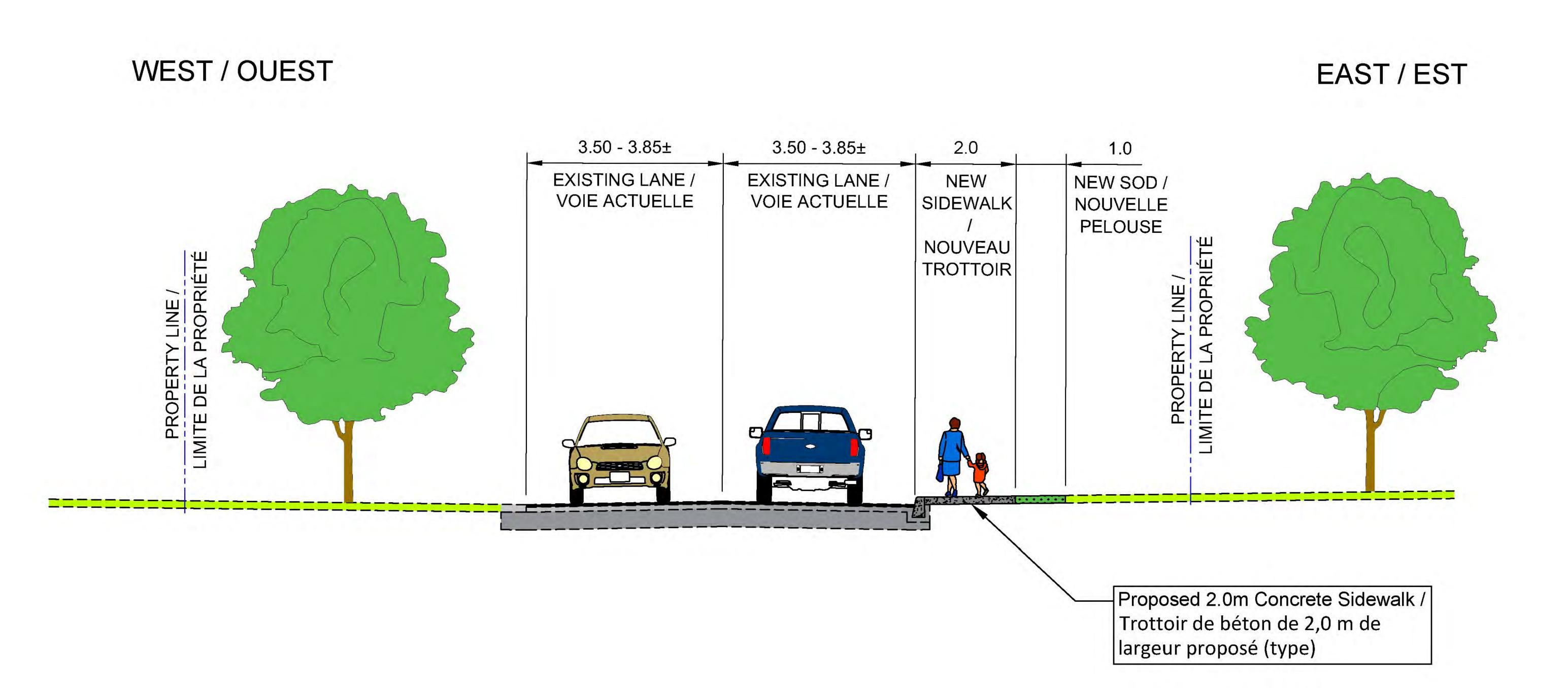
New Concrete Curb / Nouvelle bordure en béton





East side from Beaverbrook Road West to Carr Crescent North

### Typical Cross Section

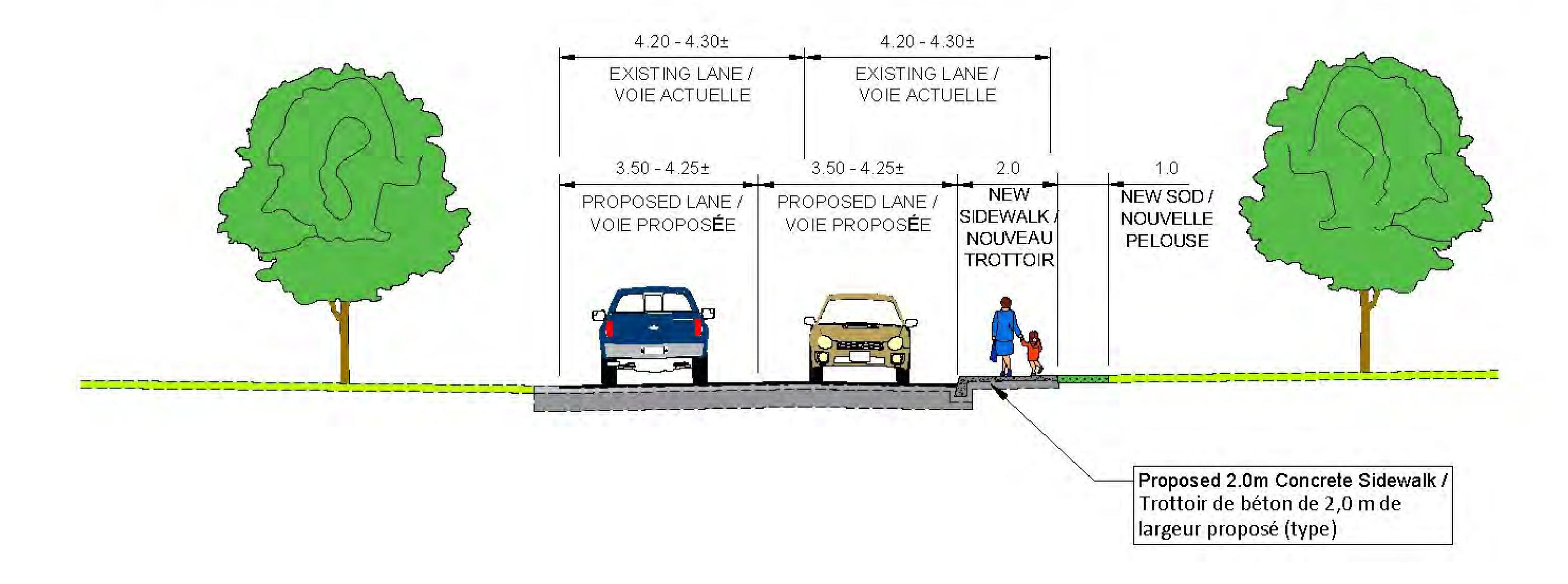




East side from Beaverbrook Road West to Carr Crescent North

### Typical Cross Section at Narrowing

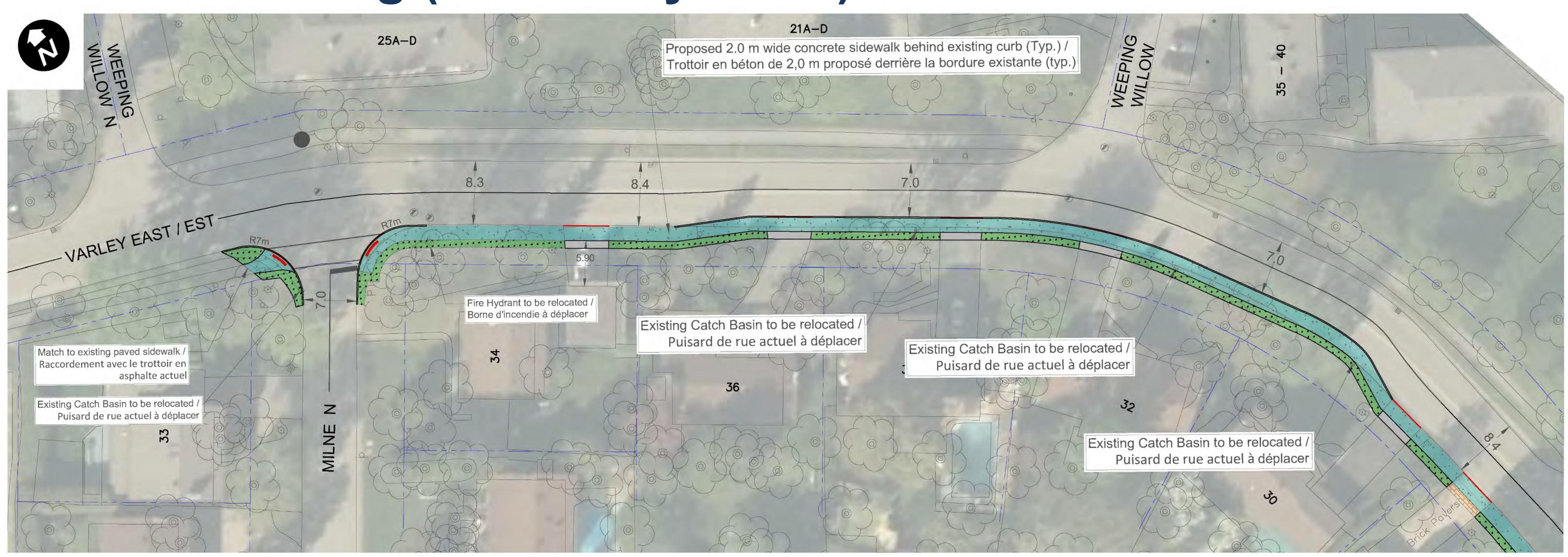
WEST / OUEST





Inner loop from Beaverbrook Road East to Milne Crescent North

# Milne Crescent north leg to Weeping Willow Lane south leg (#30 Varley Drive)

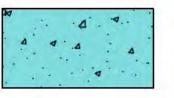


#### **General Notes:**

- All Grading to Provide Positive Drainage to the Road.
- Strips of Residential Driveways to be Removed and Reinstated.
- Width of Removal and Reinstatement of Residential Driveways Will Vary Depending on Slope Required for Drainage.
- Protect Existing Trees Within Work Zone.

#### Remarques générales :

- Tous les travaux de nivellement visent à permettre l'écoulement de l'eau.
- Des bandes d'entrées de cour résidentielles seront retirées et remises en place.
- La largeur des bandes d'entrées de cour résidentielles retirées et remises en place dépendra de la pente requise pour le drainage
- Les arbres se trouvant à l'intérieur du chantier seront protégés.



New Concrete Paving / Nouveau pavage en béton



New Asphalt Paving / Nouveau pavage en asphalte



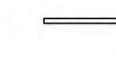
Sod / Gazon



Paver Driveway / Entrée de cour de pavé



Property line / Limite de propriété



New Concrete Curb / Nouvelle bordure en béton



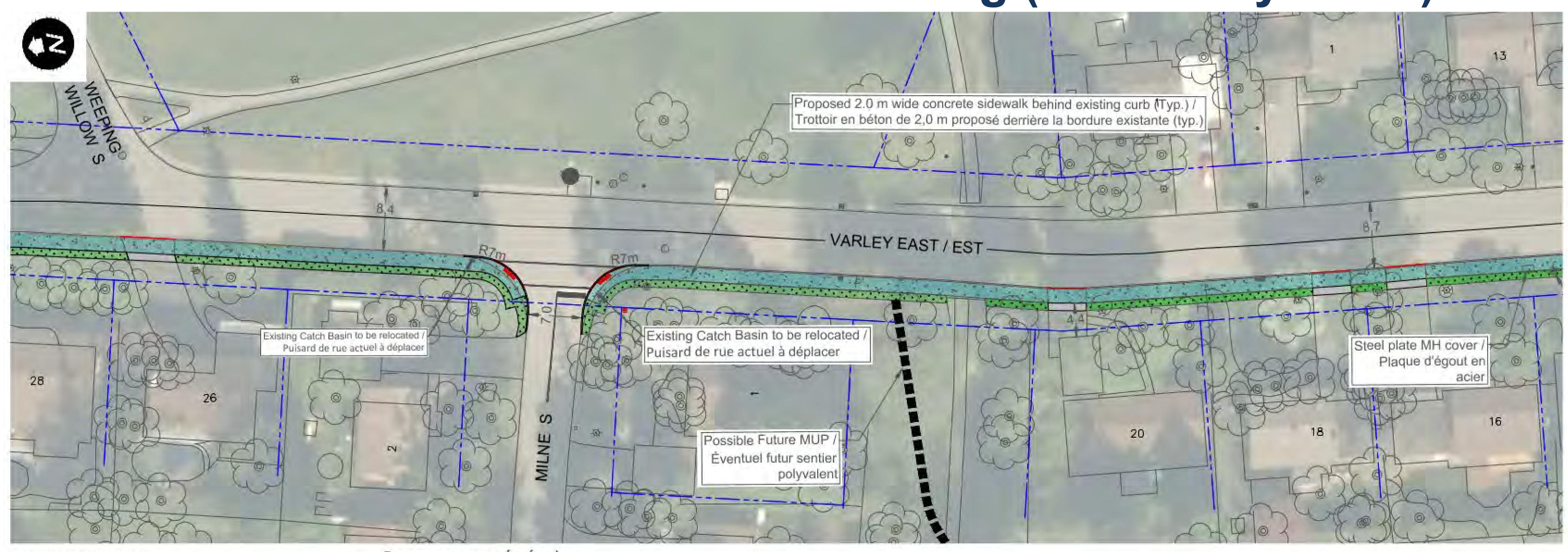
Bus Stop / Arrêt d'autobus





West side from Beaverbrook Road East to Milne Crescent North

### Weeping Willow Lane south leg (#28 Varley Drive) to south of Milne Crescent south leg (#16 Varley Drive)



#### General Notes:

- All Grading to Provide Positive Drainage to the Road.
- Strips of Residential Driveways to be Removed and Reinstated.
- Width of Removal and Reinstatement of Residential Driveways Will Vary Depending on Slope Required for Drainage.
- **Protect Existing Trees Within** Work Zone.

#### Remarques générales :


- Tous les travaux de nivellement visent à permettre l'écoulement de l'eau.
- Des bandes d'entrées de cour résidentielles seront retirées et remises en place.
- La largeur des bandes d'entrées de cour résidentielles retirées et remises en place dépendra de la pente requise pour le drainage
- Les arbres se trouvant à l'intérieur du chantier seront protégés.




New Concrete Paving / Nouveau pavage en béton



New Asphalt Paving / Nouveau pavage en asphalte




Sod / Gazon



Paver Driveway / Entrée de cour de pavé



Property line / Limite de propriété



New Concrete Curb / Nouvelle bordure en béton



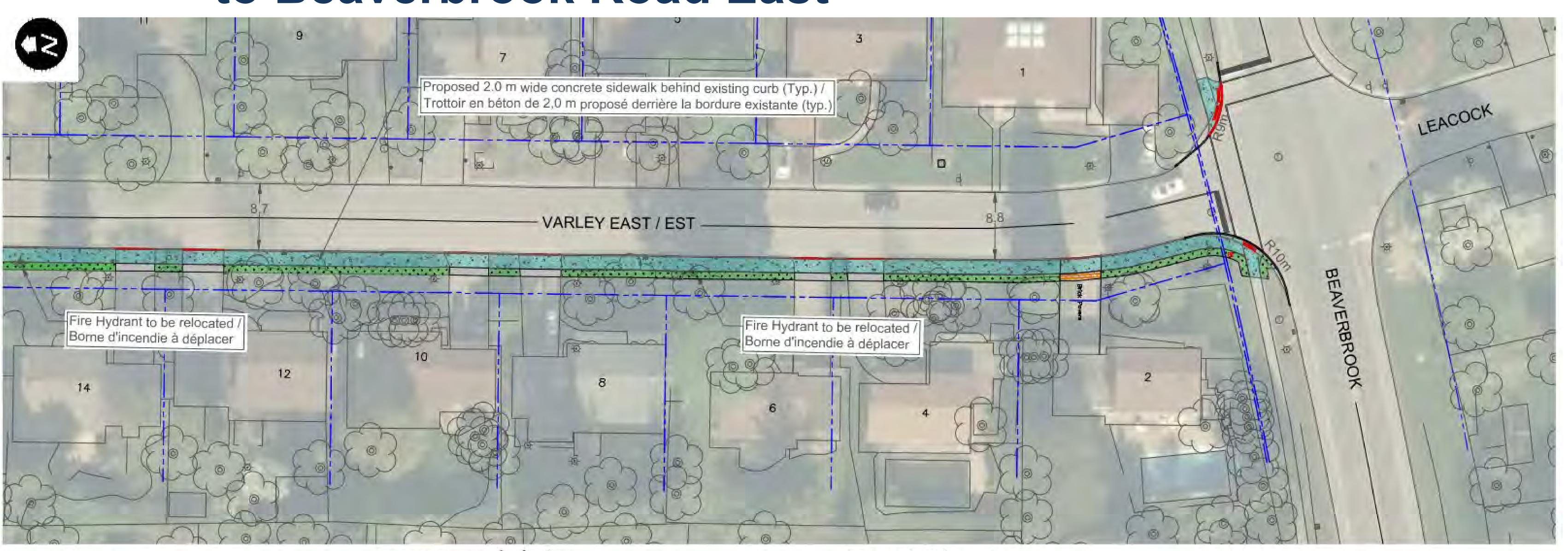
Bus Stop / Arrêt d'autobus





West side from Beaverbrook Road East to Milne Crescent North

### South of Milne Crescent south leg (#14 Varley Drive) to Beaverbrook Road East




#### General Notes:

- All Grading to Provide Positive Drainage to the Road.
- Strips of Residential Driveways to be Removed and Reinstated.
- Width of Removal and Reinstatement of Residential Driveways Will Vary Depending on Slope Required for Drainage.
- **Protect Existing Trees Within** Work Zone.


#### Remarques générales :

- Tous les travaux de nivellement visent à permettre l'écoulement de l'eau.
- Des bandes d'entrées de cour résidentielles seront retirées et remises en place.
- La largeur des bandes d'entrées de cour résidentielles retirées et remises en place dépendra de la pente requise pour le drainage
- Les arbres se trouvant à l'intérieur du chantier seront protégés.


#### Legend / Légende




New Concrete Paving / Nouveau pavage en béton



New Asphalt Paving / Nouveau pavage en asphalte



Sod / Gazon



Paver Driveway / Entrée de cour de pavé



Property line / Limite de propriété



New Concrete Curb / Nouvelle bordure en béton



Bus Stop / Arrêt d'autobus

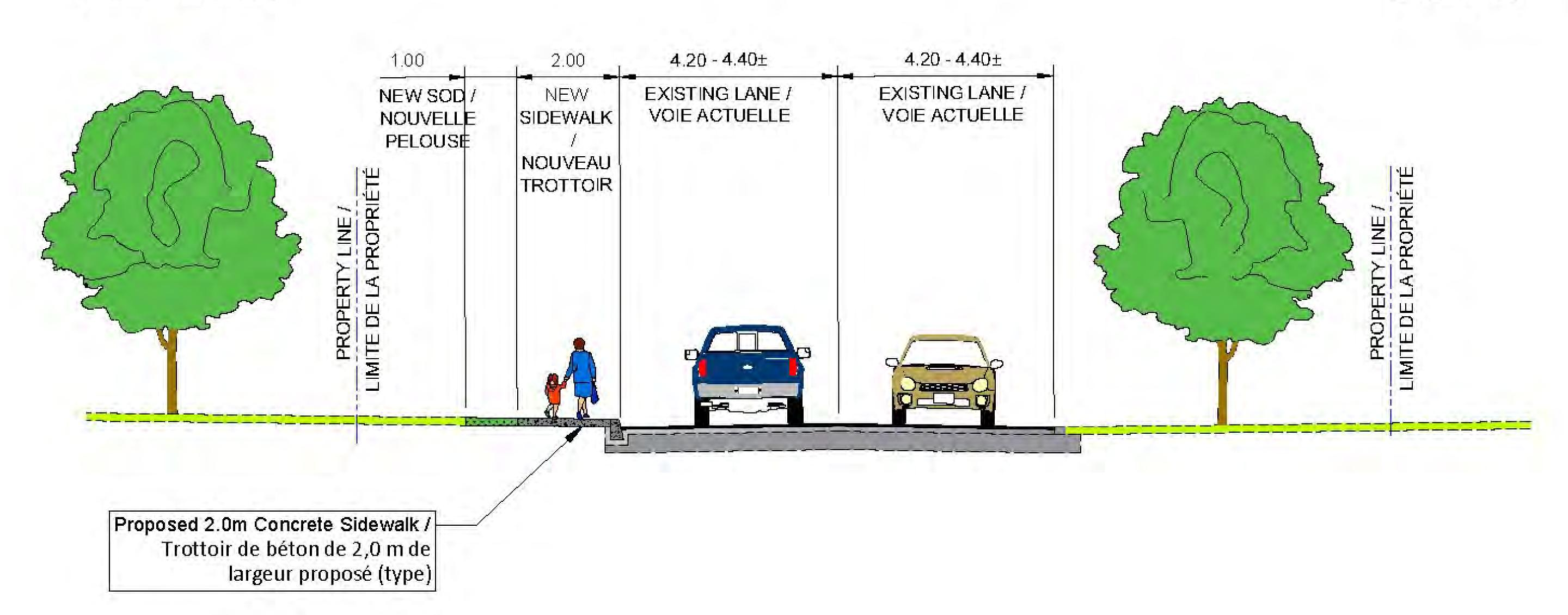




West side from Beaverbrook Road East to Milne Crescent North

### Typical Cross Section

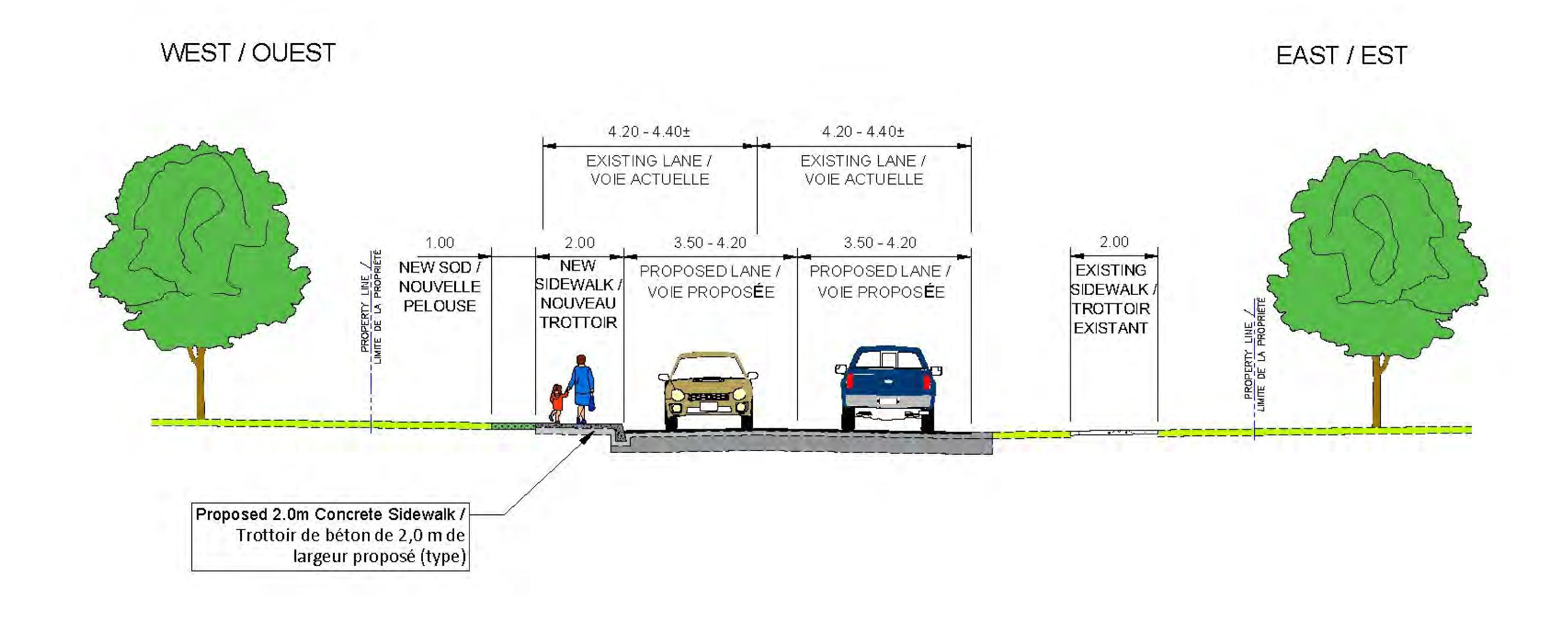
WEST / OUEST





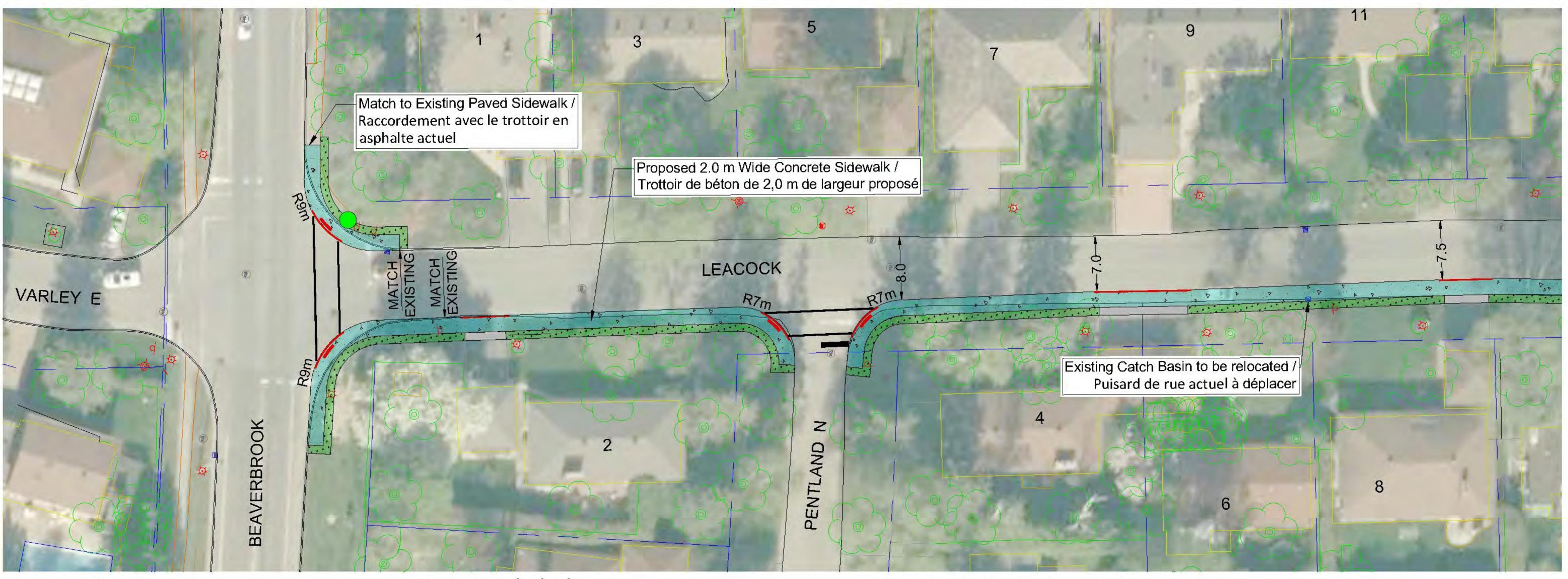
West side from Beaverbrook Road East to Milne Crescent North

### Typical Cross Section at Narrowing





# Beaverbrook Road to south of Pentland Crescent north leg (#8 Leacock Drive)




#### **General Notes:**

- All Grading to Provide Positive Drainage to the Road.
- Strips of Residential Driveways to be Removed and Reinstated.
- Width of Removal and Reinstatement of Residential Driveways Will Vary Depending on Slope Required for Drainage.
- Protect Existing Trees Within Work Zone.

#### Remarques générales :

- Tous les travaux de nivellement visent à permettre l'écoulement de l'eau.
- Des bandes d'entrées de cour résidentielles seront retirées et remises en place.
- La largeur des bandes d'entrées de cour résidentielles retirées et remises en place dépendra de la pente requise pour le drainage
- Les arbres se trouvant à l'intérieur du chantier seront protégés.

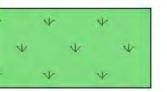
#### Legend / Légende




New Concrete Paving / Nouveau pavage en béton



New Asphalt Paving / Nouveau pavage en asphalte




Sod / Gazon



Paver Driveway / Entrée de cour de pavé



Property line / Limite de propriété



New Concrete Curb / Nouvelle bordure en béton

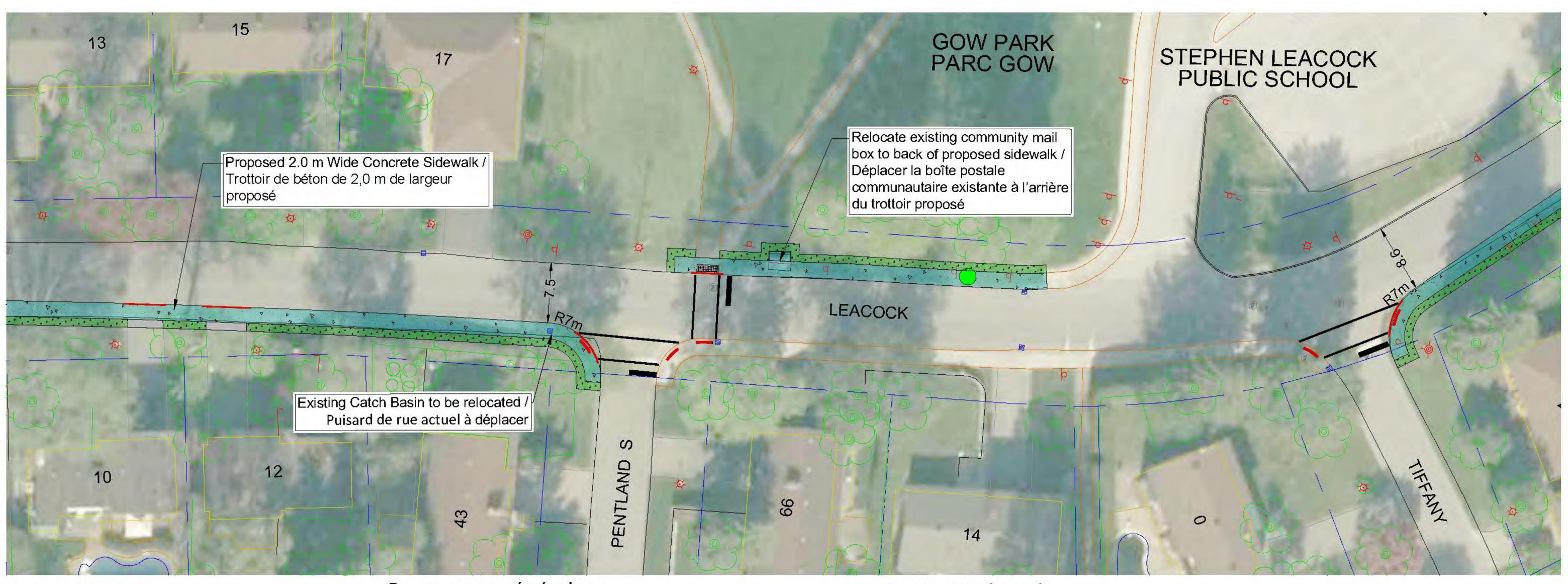


Bus Stop / Arrêt d'autobus





### North of Pentland Crescent north leg (#10 Leacock Drive) to Tiffany Crescent




#### **General Notes:**

- All Grading to Provide Positive Drainage to the Road.
- Strips of Residential Driveways to be Removed and Reinstated.
- Width of Removal and Reinstatement of Residential **Driveways Will Vary Depending** on Slope Required for Drainage.
- **Protect Existing Trees Within** Work Zone.

#### Remarques générales :

- Tous les travaux de nivellement visent à permettre l'écoulement de l'eau.
- Des bandes d'entrées de cour résidentielles seront retirées et remises en place.
- La largeur des bandes d'entrées de cour résidentielles retirées et remises en place dépendra de la pente requise pour le drainage
- Les arbres se trouvant à l'intérieur du chantier seront protégés.


#### Legend / Légende




New Concrete Paving / Nouveau pavage en béton



New Asphalt Paving / Nouveau pavage en asphalte



Sod / Gazon




Paver Driveway / Entrée de cour de pavé



Property line / Limite de propriété



Bus Stop / Arrêt d'autobus

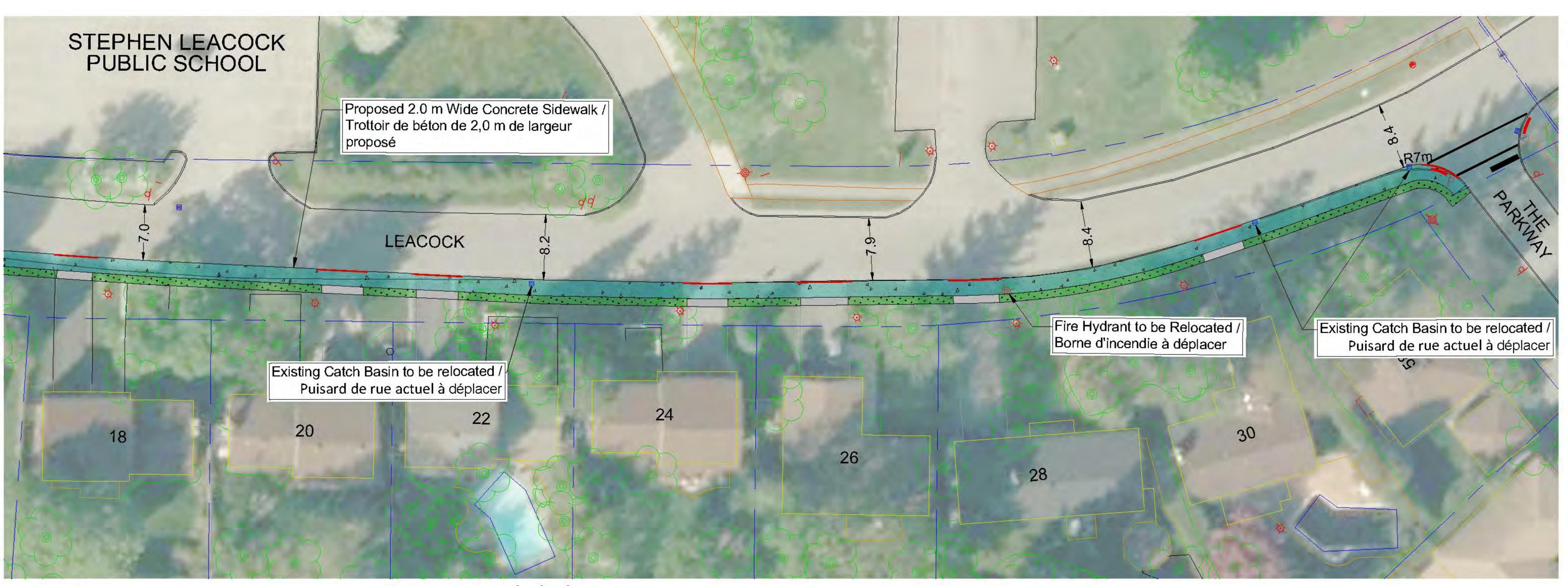


New Concrete Curb / Nouvelle bordure en béton





### Tiffany Crescent (#18 Leacock Drive) to The Parkway



#### **General Notes:**

- All Grading to Provide Positive Drainage to the Road.
- Strips of Residential Driveways to be Removed and Reinstated.
- Width of Removal and Reinstatement of Residential **Driveways Will Vary Depending** on Slope Required for Drainage.
- **Protect Existing Trees Within** Work Zone.


#### Remarques générales :

- Tous les travaux de nivellement visent à permettre l'écoulement de l'eau.
- Des bandes d'entrées de cour résidentielles seront retirées et remises en place.
- La largeur des bandes d'entrées de cour résidentielles retirées et remises en place dépendra de la pente requise pour le drainage
- Les arbres se trouvant à l'intérieur du chantier seront protégés.

#### Legend / Légende



New Concrete Paving / Nouveau pavage en béton



Sod / Gazon




Property line / Limite de propriété




Bus Stop / Arrêt d'autobus



New Asphalt Paving / Nouveau pavage en asphalte



Paver Driveway / Entrée de cour de pavé



New Concrete Curb / Nouvelle bordure en béton



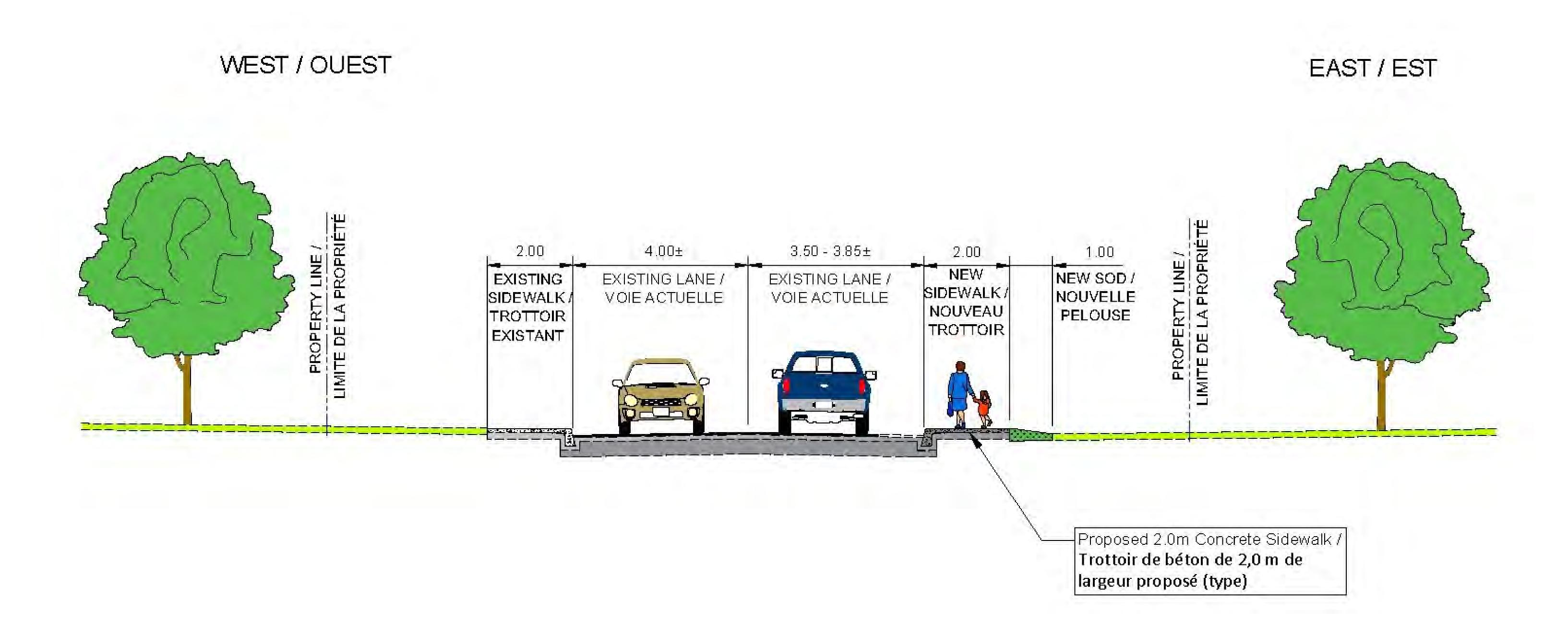


### Typical Cross Section

WEST / OUEST EAST / EST  $4.00 \pm$ 4.00± EXISTING LANE / EXISTING LANE / VOIE ACTUELLE VOIE ACTUELLE Y LINE / PROPRIÈTÉ 3.50 - 4.00± 1.00 3.50 - 4.00± 2.00 NEW NEW SOD / PROPOSED LANE / PROPOSED LANE / SIDEWALK NOUVELLE VOIE PROPOSÉE VOIE PROPOSÉE NOUVEAU PELOUSE TROTTOIR IMITE DE Proposed 2.0m Concrete Sidewalk / Trottoir de béton de 2,0 m de largeur proposé (type)



### Typical Cross Section – Gow Park





### Estimated timelines for this proposed project would be:

2020 Finalize Approvals

2021 Detailed Design

2022 Construction



# Next Steps

Please provide your comments by February 8, 2021 to:

Jessica Lloy, Pedestrian & Cycling Technologist

Transportation Planning

Transportation Policy and Networks

City of Ottawa

jessica.lloy@ottawa.ca

 The City will complete project planning with consideration for comments received.